When Recorded Return to:

Craig B. Terry
Parsons Behle & Latimer
2901 Ashton Boulevard, Suite 210
Lehi, Utah 84043

01110230 B: 2507 P: 0545

Page 1 of 32

Rhonda Francis Summit County Recorder 05/07/2019 01:52:15 PM Fee \$138.00 By COALITION TITLE AGENCY, INC.

Electronically Recorded

AN AFFIDAVIT PERTAINING TO THE INTENT AND PURPOSE OF THE APPROVAL AND RECORDING OF THE 2017 2ND AMENDMENT TO A RE-SUBDIVISION OF LOTS NO. 1 AND NO. 2

SILVER LAKE VILLAGE NO. 1 SUBDIVISION AMENDED THE SILVER LAKE VILLAGE NO. 1 SUBDIVISION

THIS AFFIDAVIT PERTAINS TO THE INTENT OF APPROVAL AND RECORDING OF THE 2017 2ND AMENDMENT TO A RE-SUBDIVISION OF LOTS NO. 1 AND NO. 2 SILVER LAKE VILLAGE NO. D SUBDIVISION that also amended LOT D OF THE SILVER LAKE VILLAGE NO. 1 SUBDIVISION (this "Affidavit") is executed by ECCKIDS LIMITED LIABILITY COMPANY, a Wyoming limited liability company ("ECCKIDS"), DVP, ELC, a Utah limited liability company ("DVP"), SILVER LAKE VILLAGE PLAZA ASSOCIATION, a Utah non-profit corporation (the "Association"), and PARK CITY MUNICIPAL CORPORATION (the "City").

RECITALS

- A. SILVER LAKE VILLAGE NO. 1 SUBDIVISION was recorded in the Office of the Recorder of Summit County on June 21, 1989 as Entry No. 309534. A copy of the recorded Silver Lake Village No. 1 Subdivision is attached hereto as Exhibit A.
- B. RE-SUBDIVISION OF LOTS NO. 1 AND NO. 2 SILVER LAKE VILLAGE NO. 1 SUBDIVISION was recorded in the Office of the Recorder of Summit County, Utah on November 8, 1989 as Entry No. 315566. A copy of the recorded Re-Subdivision of Lots No. 1 and No. 2 Silver Lake Village No. 1 Subdivision is attached hereto as **Exhibit B**.
- THE RECORD OF SURVEY MAP OF GOLDEN DEER PHASE I, A UTAH CONDOMINIUM PROJECT (the "Golden Deer Condominium Plat") was recorded in the Office of the Recorder of Summit County, Utah on December 27, 1990 as Entry No. 334606. A copy of the recorded Golden Deer Condominium Plat is attached hereto as Exhibit C.
- D. A FIRST AMENDED GOLDEN DEER CONDOMINIUM PLAT was recorded in the Office of the Recorder of Summit County, Otah on November 2, 2007 as Entry No. 00829718. A copy of the recorded First Amended Golden Deer Condominium plat is attached hereto as **Exhibit D**.
- The 2ND AMENDMENT TO A RE-SUBDIVISION OF DOTS NO. 1 AND NO. 2 SILVER LAKE VILLAGE NO. 2 SUBDIVISION that also amended SILVER LAKE VILLAGE NO. 1 SUBDIVISION (also known as the "2017 2nd Amendment"), was recorded in

the Office of the Recorder of Summit County, Utah on September 12, 2017 as Entry No. 1077411. A copy of the recorded 2017 2nd Amendment is attached hereto as **Exhibit** E.

- F. The boundary description of the real property (the "Real Property") that is described within the 2017 2nd Amendment is set forth in **Exhibit F** attached hereto and incorporated herein by this reference. The Real Property subject to the 2017 2nd Amendment is more simply described as Lot D of SILVER LAKE VILLAGE NO.1 SUBDIVISION and Lots E, R and G of the RE-SUBDIVISION OF LOTS NO. 1 AND NO.2 SILVER LAKE VILLAGE NO.1 SUBDIVISION. The Golden Deer Condominiums are located on Lot D.
- G. A portion of the Real Property described by the 2017 2nd Amendment and which is described in **Exhibit** F attached hereto is referred to as LOT D ("LOT D").
- H. The Golden Deer Condominium Plat pertains to and affects all or most of the portion of the Real Property that is described within the 2017 2nd Amendment as LOT D.
- The 2017 2nd Amendment was approved by the Park City Council upon passing and adopting ORDINANCE 2016-33, on December 15, 2016, set forth and attached as **Exhibit** G.
- J. ORDINANCE 2016-53 states that the 2017 2nd Amendment amends Lots D, F, G and H, as further described above, subject to specific Findings of Fact, Conclusions of Law and Conditions of Approval that provide for the intent of this plat amendment.
- K. Finding of Fact #3 of Ordinance 2016-53 states the property subject to this 2017 2nd Amendment consists of platted Lots D, F, G and H of the Re-Subdivision of Lots No. 1 and No. 2 Silver Lake Village No. 1 Subdivision.
- L. Finding of Fact #4 of Ordinance 2016-53 states this plat amendment (2017 2nd Amendment) creates one (1) lot of record, to be known as Lot I, from three platted lots, namely F, G and H.
- M. Finding of Fact #7 of Ordinance 2016- 53 states per the existing plat, Lot D consists of 10,082 sf of fee simple lot area and 5,122 sf of pedestrian and skier circulation and easement area. Lot D is amended to reflect the as-built condition of the building by increasing the skier and pedestrian circulation easement by 749 sf and decreasing the fee simple area by the same amount. An easement for the bridge connection is proposed on a portion of Lots D and I. Amending Lot D will result in 9,333 sf of fee simple area and 5,871 sf of skier easement.
- N. Finding #16 of Ordinance 2016-53 states, a condominium plat known as Golden Deer Condominiums, was recorded on Lot D, as the existing Goldener Hirsch Linn. The condominium plat was amended in 2007 to add 272 of to the restaurant.
- O. Findings of Fact #13 and #14 of Ordinance 2016-53 state that a condominium plat known as Mont Cervin Villas, was recorded on Lot F, as Phase 2 of the existing Mont Cervin Villas Condominiums, which were constructed on Lot E. Lot E is not part of this plat amendment. Mont Cervin Villas on Lot F, owned by the applicant, were not constructed. Further Finding of Fact #14 states that the applicant will vacate the Mont Cervin Villas.

condominium plat on Lot F with recordation of this plat amendment, or with recordation of a new condominium plat. Note 5 on the 2017 2nd Amendment memorializes an agreement vacating the unbuilt Mont Cervin Villa condominium units by referencing the recording book and page of the agreement.

- P. There are no Findings, Conclusions or Conditions stated in Ordinance 2016-53 that approve or indicate intent to vacate the recorded Golden Deer Condominiums that are located on Lot D.
- Q. The 2017 2nd Amendment did not intend to change the boundary or total area of Lot D that remains at 15,204 square feet and intended only to amend the pedestrian and skier circulation easements located outside of the building.
- R. The 2017 2nd Amendment did not intend to vacate the Golden Deer Condominium Plat from the fee simple area of Lot D that represents an accurate and surveyed description of the Golden Deer Condominium building and common area.
- S. By executing and causing to be recorded the 2017 2nd Amendment, DVP ECKIDS, the Association and the City did not intend to vacate nor to amend the Golden Deer Condominium Plat, and DVP ECCKIDS, the Association and the City desire to evidence such intention by executing and causing to be recorded this Affidavit.

CERTIFICATION

NOW THEREFORE, in consideration of the foregoing Recitals, DVP, ECCKIDS, the Association and the City, do hereby certify and affirm that DVP, ECCKIDS, the Association and the City, by executing and causing the 2017 2nd Amendment to be recorded in the Office of the Recorder of Summit County, Utah. (i) did not vacate nor amend the Golden Deer Condominium Plat; (ii) did not have any approval, as evidenced in Ordinance 2016-53, to vacate or amend the Golden Deer Condominium Plat; and (iii) any conflict between the 2017 2nd Amendment and Golder Deer Condominium Plat was clerical error, as the parties did not intend to vacate nor to amend the Golden Deer Condominium Plat. Park City further requests that the County assess each of the separate condominium units identified on the original Golden Deer Condominium Plat as a separate tax parcel.

[Signatures on following page]

IN WITNESS WHEREOF, DVP, ECCKIDS, the Association and the City have caused this Affidavit to be executed by persons duly authorized to execute the same.

> ECCKIDS LIMITED LIABILITY COMPANY, a Wyoming limited liability company

Name: C. Hope Eccles

Title: Manager

DVP, ELC, a Utah limited liability company

Approved as to Form:

Craig B. Terry of Parsons Behle

Latimer, Attorney for Ecckids Limited Liability Company and for DVP, LLC

Name: C. Hope Eccles

Title: Manager

SILVERIAKE VILLAGE PLAZA ASSOCIATION, a Utah non-profit corporation

Name: Steven Issovits

Title: President()

Approved as to Form:

PARK CITY MUNICIPAL CORPORATION

Mark Harrington

Park City Attorney

Attest:

CORPORATE Seal

MARCH 1 1884

City Recorder of Park City Municipal

Corporation

01110230 Page 4 of 32 Summit County

4815-7553-0133v2

STATE OF UTAH COUNTY OF SAFA The foregoing instrument was acknowledged before me this Aday of May, 2019, by C. Hope Eccles, in her capacity as the Manager of ECCKIDS LIMITED LIABILITY COMPANY, a Wyoming limited liability company. DIAN POLLARD TARY PUBLIC STATE OF UTAH NOTAŘY PUBLIC OMMISSION# 690404 OMM. EXP. 08-24-2020 STATE OF UTAH COUNTY OF Salt The foregoing instrument was acknowledged before me this ____ day of May, 2019, by C. Hope Eccles, in her capacity as the Manager of DVP, LLC, a Utah limited liability company. DIAN POLLARD NOTARY PUBLIC NOTARY PUBLIC-STATE OF UTAH COMMISSION# 690404 COMM. EXP. 08-24-2020 STATE OF UTAH COUNTY OF Summit The foregoing instrument was acknowledged before me this Loth day of May, 2019 by Steven Issowits, in his capacity as the President of SILVER LAKE VILLAGE PLAZA ASSOCIATION, a Utah non-profit company.

01110230 Page 5 of 32 Summit County

MAEMAIR

NOTARY PUBLIC - STATE OF UTAH

COMMISSION# 694862

COMM. EXP. 05-14-2023

		961			[P]
STATE OF UT	TAH ATAM)			
COUNTY OF	UTAH		^	71.00	
The for by Craig B. Te	egoing instrument was acrry.	cknowledged before	me this Aday	of May, 2019,	[7]
	KATHIE LYNNE RICHMOND NOTARY PUBLIC STATE OF UTAN COMMISSIONS 685330 COMM. EXP. 09-30-2019	Kath NOTARY	J. Rich PUBLIC	of May, 2019,	9
			\\\\\\\\\\\\\\\\\\\\\\\\\\\\\\\\\\\\\\	76	1
STATEOFUT	TAH Summt regoing instrument was according to big connective as the	90 ⁵ 1	me this Gut day		. JOST 1
COUNTY OF	Summet))	and the same of th		
The for by Mark Harrin	regoing instrument was ac ngton in his capacity as th	eknowledged before the City Attorney for F	<u> </u>	of May, 2019, Corporation.	
		NOTARY	watten	Afus .	.081
		NOTARY	PUBLIC Notary Public LISA ROADFU: Commission #58354		<i>)</i>
			Notary Public LISA ROADFU: Commission #8835/ My Commission Expl June 4, 2019 State of Utal	SS OFFICE	
					P. J.
		\&			
			State of Utal		
					.051
		- . æ			<u>ک</u>
4815-7553-0133v2		6 011102	30 Page 6 of 32 S	ummit County	

EXHIBIT A COPY OF THE RECORDED SILVER LAKE VILLAGE NO. 1 SUBDIVISION EXHIBIT A
VER LAKE White fifther all the fifther Unio Hindred and Color of the state of the s Ultio Made at the state of the 1 01110230 Page 7 of 32 Sum

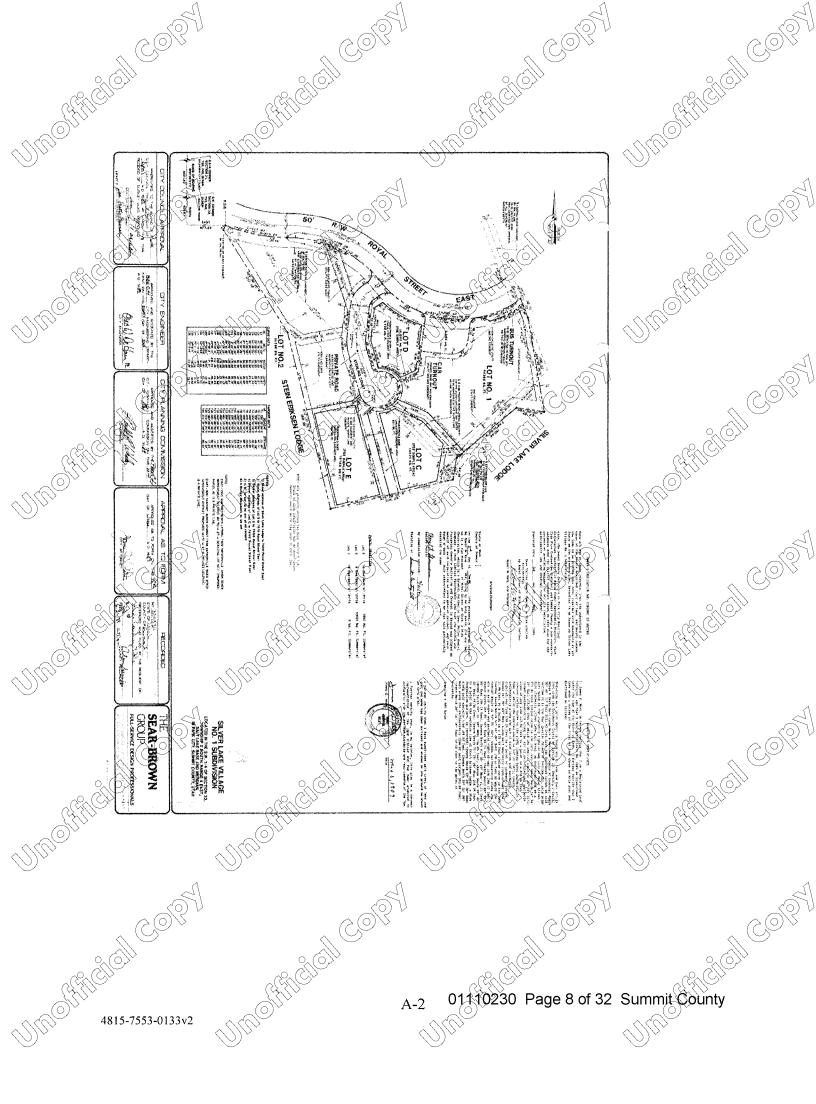


EXHIBIT B
SDIVISION White Mile and Control of the contro COPY OF THE RECORDED RE-SUBDIVISION OF LOTS NO. 1 AND NO. 2 SILVER United Read of Control United Read Control Uni 01110230 Page 9 of 32 Summit County


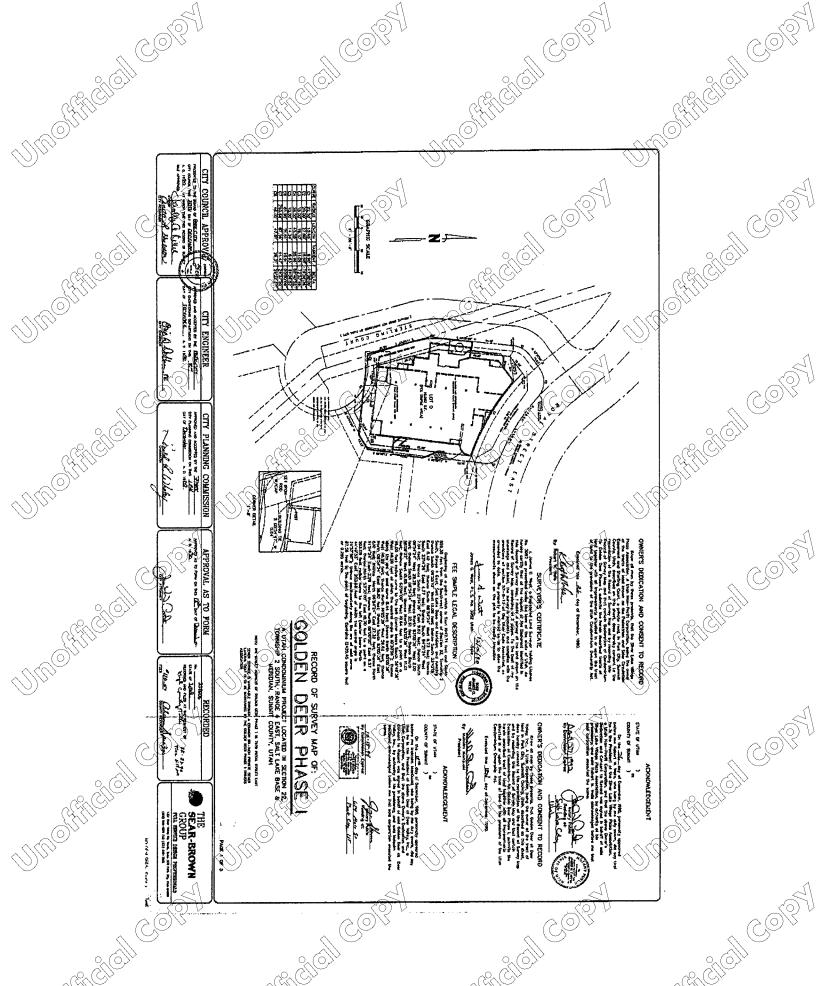
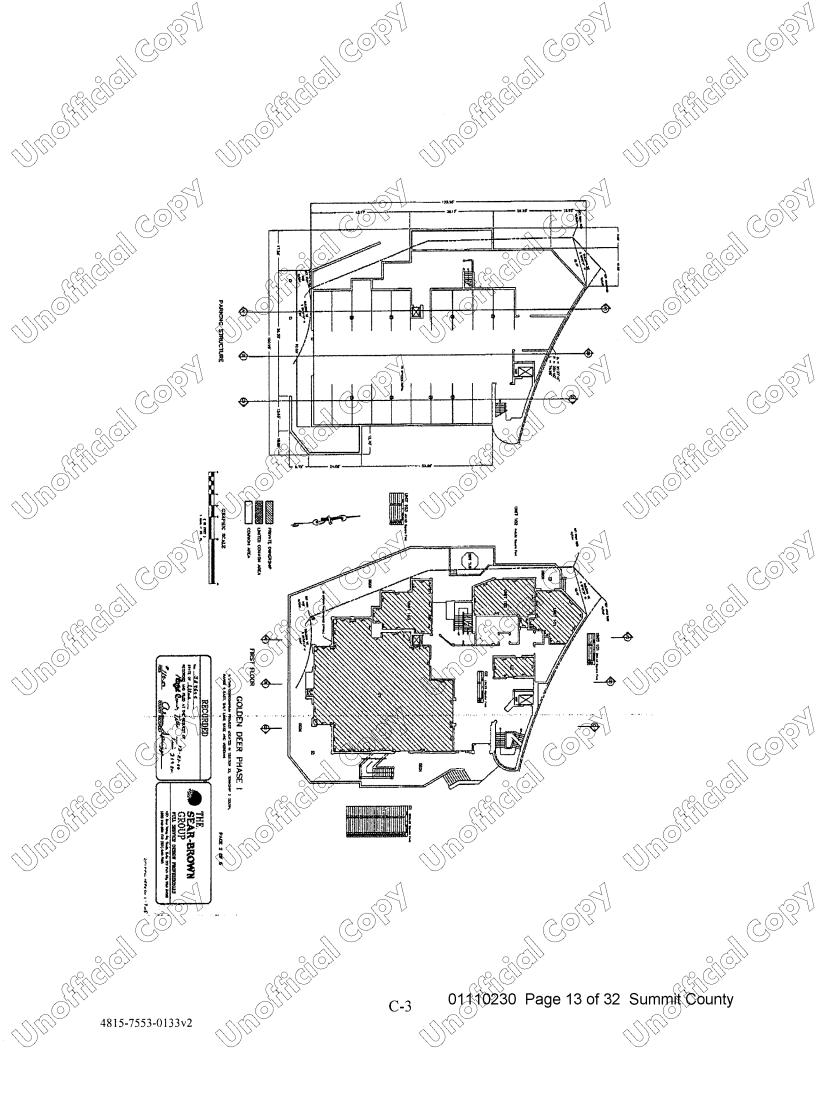


EXHIBIT C

COPY OF THE RECORDED GOLDEN DEER CONDOMINIUM PLAT EXHIBIT C
GOLDEN White fifther all the fifther INTERPRETATION UNDERFRENCE OF THE STATE OF T Ultroffted Copy Ultroffted Leep 1 1 011 0230 Page 11 of 32 Sur



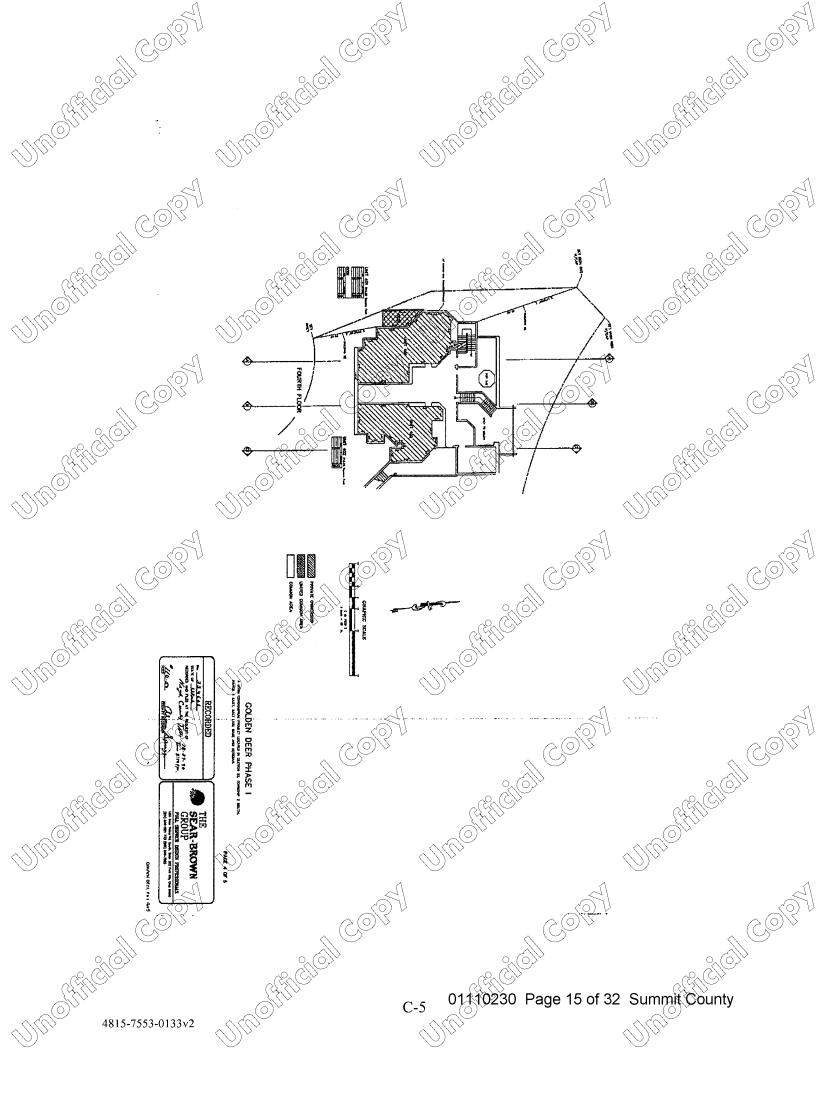


COLDEN DEER PHASE (

OCHORNO (CAUD & SECON D. TOWNS) AND COLDEN DEER PHASE (

OCHORNO (CAUD & SECON D. TOWNS) AND COLD (CAUD & SECON D. TOWNS)

OCHORNO (CAUD & SECON D. TOWNS) AND COLD (CAUD & SECON D. TOWNS) . 01110230 Page 14 of 32 Summit County 4815-7553-0133v2



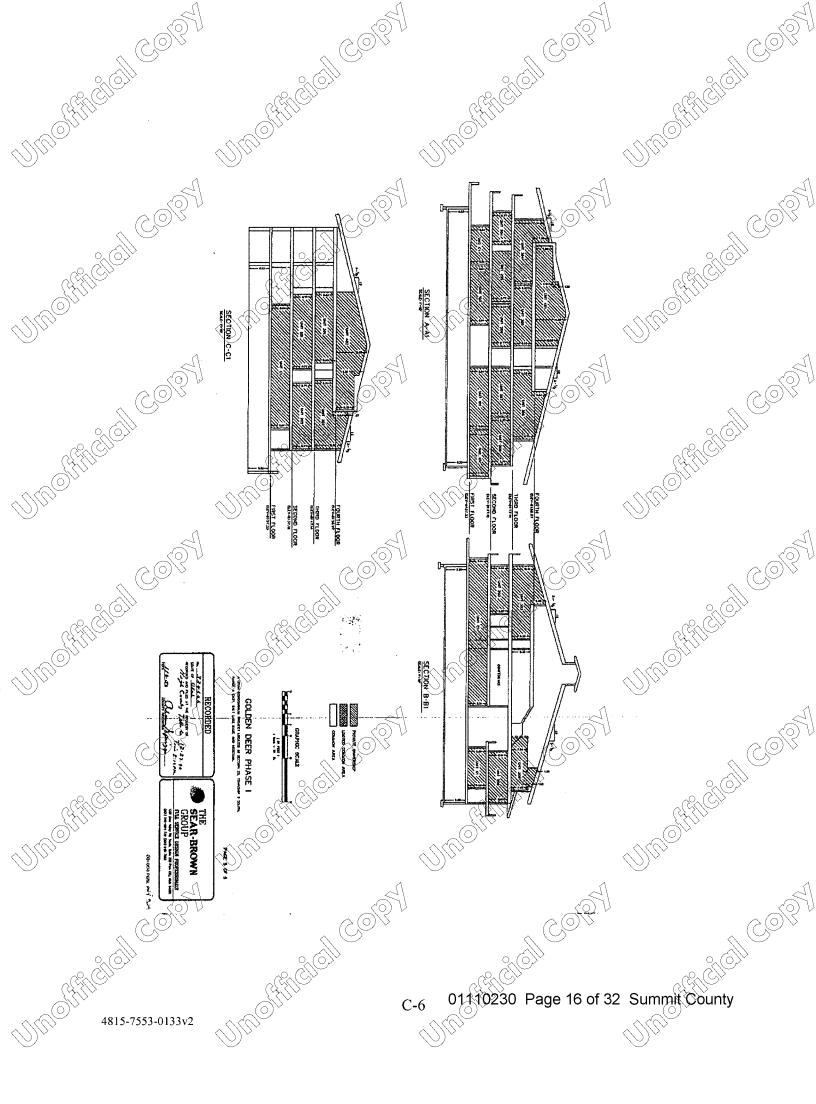


EXHIBIT D

COPY OF THE RECORDED FIRST AMENDED GOLDEN DEER CONDOMINIUM
PLAT Wire of the deal Control of the deal Control of the deal of the de White Made and the state of the 01110230 Page 17 of 32 Summit County

POTENTY TO CONTROL THAT SATISFACT A THE MAIN WATER Golden Deer Phase Addition to Unit CI First Amendment 011 0230 Page 18 of 32 Summit County D-2 4815-7553-0133v2

EXHIBIT E COPY OF THE RECORDED 2017 2ND AMENDMENT White fifther all the fifther Unnofficial Colors

Unnofficial Colors

Unnofficial Colors ADEI

Who fifthered leading to the state of Ultrofficed Copy of Ultrofficed Copy of the organization of the or 01110230 Page 19 of 32 Sur ENSIGN 2ND AMENDMENT TO A RE-SUBDIVISION OF LOTS NO. 1 AND NO. 2 SILVER LAKE VILLAGE NO. 1 SUBDIVISION Comes M. am City and the last manager 100

E-2

EXHIBIT F

REALSPROPERTY DESCRIBEDON 2017 **AMENDMENT**

> 2nd Amendment to a Re-Subdivision of Lots No. 1 and No. 2. Silver Lake Village No. (Subdivision

> CURRENT LOTS: D, F, G & H of the A Re-subdivision of Lots No. 1 and No. 2 Silver Lake Village No. 1 Subdivision.

More particularly described as follows:

LOT

Beginning at a point South 653.91 feet and East 677.23 feet from the Southwest Corner of Section 22, Township 2 South Range 4 East, Salt Lake Base & Meridian, and running:

thence Easterly 117.93 feet along the arc of a 275.00 foot radius curve to the left (center bears North 24°34'16" East and the chord bears South 77°42'52" East 117.93 feet with a central angle of 24°34'16");

thence Southeasterly \$\frac{1}{3}\frac{3}{4}\$ feet along the arc of a 2\frac{1}{2}\frac{3}{4}\$ foot radius curve to the right (center bears South and the chord bears South 66°36'05 East 168.67 feet with a central angle of 46°47'50");

thence Southerly 28.88 feet along the arc of a 20.01 feet radius curve to the right (center bears South 60°48'00" West and the chord bears South 12°08'45" West 26.44 feet with a central angle of 82°41'31");

thence South 53°30'20" West 10.00 feet;

thence Southwesterly 47.67 feet along the arc of a 57.50 foot radius curve to the left (center bears South 36°30'00" East and the chord bears South 29°45'00" West 46,32 feet with a central angle of 47°30'00");

thence South 06°00'00" West 64.18 feet;

thence Southerly 33.82\feet along the arc of a 96.90\foot radius curve to the left (center bears South 84°00'00" East and the chord bears South 04%00000 East 33.65 feet with a central angle of 20°00'00"):

thence South 14°00'00" East 88.27 feet

Thence South 45°00'00" West 19:95 feet;

thence South 77°40'00"\West 87.51 feet;

thence North 12°20'00" West 163.89 feet;

thence North 29°30'00" West 241.89 feet;

thence North 24°34'16" East 10.00 feet to the point of beginning.

Contains 50,785 square feet or 1.166 acres.

LOT D

Mother Color

Beginning at a point East 997.541 feet and South 974.43 feet from the Southwest Corner of Section 22, Township 2 South, Range 4 East, Salt Lake Base & Meridian, and running:

thence Northwesterly 45.54 feet along the arc of a 38.00 foot radius curve to the left (center bears South 63°03'14" West and the chord bears North 61°16'49" West 42.87 feet with a central angle of 68°40'06");

thence Northwesterly 14.24 feet along the arc of a 10.00 foot radius curve to the right (center bears North 05°36'52" West and the chord bears North 54°48'26" West 13.07 feet with a central angle of 81°36'52");

thence North 14°00'00" West 40.78 feet;

thence Northerly 21.61 feet along the arc of a 61.90 foot radius curve to the right (center bears North 76°00'00" East and the chord bears North 04°00'00" West 21.50 feet with a central angle of 20°00'00";

thence North 06°00'00" East 64.18 feet;

thence Northeasterly 18.65 feet along the arc of a 22.50 foot radius curve to the right (center bears South 84°00'00" East and the chord bears North 29°45'00" East 18.12 feet with a central angle of 47°30'00");

thence North 53°36°00" East 15.00 feet;

thence Easterly 23.76 feet along the arc of a 19.59 foot radius curve to the right (center bears South 37:18'49" East and

01110230 Page 22 of 32 Summit County

the chord bears North 87°25'44" East 22:33 feet with a central angle of 69°29'04");

thence Southeasterly 63.80 feet along the arc of a 178.64 Ifoot radius curve to the left (center bears North 44°25'32" East\and the chord bears South 55°48'18" East 63.46 feet with a central angle of 20°27'40");

thence Southeasterly 19.10 feet along the arc of a 15.00 foot radius curve to the right (center bears South 23°58'02" West and the chord bears South 29°33'23" East 17.83 feet with a central angle of 72°57'10");

thence South 06°55'12" West 108.62 feet;

thence South 63°93°30° West 43.33 feet to the point of es. Affiliation of the control of th beginning.

Contains 15,206 square feet or 0.349 acres.

01110230 Page 23 of 32 Summit County F-3

4815-7553-0133v2

Une Madal Coff! Whishfile all Coff of Unice the all Coff of Ultio Medial Colors , 01110230 Page 24 of 32 Sum Ordinance No. 2016-53

> AN ORDINANCE APPROVING A 2ND AMENDMENT TO A RE-SUBDIVISION OF LOTS NO. 1 AND NO. 2 SILVER LAKE VILLAGE NO. 1 SUBDIVISION, AMENDING LOT D OF SILVER LAKE VILLAGE NO. 1 SUBDIVISION, AND AMENDING LOTS F. G, AND H OF A RE-SUBDIVISION OF LOTS NO. 1 AND NO 2 SILVER LAKE VILLAGE NO. 1 SUBDIVISION LOCATED AT 7520-7570 ROYAL STREET EAST, PARK CITY, UTAH.

WHEREAS, the owners of the property located at 7520-7570 Royal Street East has petitioned the City Council for approval of a plat amendment; and

WHEREAS, on September 10, 2016, the property was properly noticed according to the requirements of the Land Management Code and legal notice was published in the Park Record; and

WHEREAS, on September 14, 2016, the property was posted and notice was sent to property owners within 300 feet; and

WHEREAS, the Planning Commission held a work session on January 13, 2016, and public hearings on September 28th, October 26th, November 9th, and November 30th, 2016, to receive input on the plat amendment; and)

WHEREAS, the Planning Commission, on November 30, 2016, forwarded a positive recommendation to the City Council; and,

WHEREAS, on December 15, 2016, the City Council held a public hearing to réceive input on the plat amendment) and

WHEREAS, there is good cause and it is in the best interest of Park City, Utah to approve the plat amendment.

NOW, THEREFORE BE IT ORDAINED by the City Council of Park City. Utah as follows:

SECTION 1. APPROVAL. The 2nd Amendment to the Re-Subdivision of Lots No. 1 and No. 2 Silver Lake Village No. 1 Subdivision plat amendment, Amending Lots D, F, G, and H located at 7520-7570 Royal/Street East, as shown on Exhibit A, is approved subject to the following Findings of Facts, Conclusions of Law, and Conditions of Approval:

Findings of Fact:

- 1. The property is located at 7520, 7530, 7540, and 7570 Royal Street East.
- 2. The property is in the Residential Development (RD) Zoning District and is subject to the Deer Valley Master Planned Development, as amended.

The subject property consists of platted Lots D, F, G, and H of the Re-Subdivision of Lots No.1 and No. 2 Silver Lake Village No. 1 Subdivision.

- This plat amendment creates one (1) lot of record, to be known as Lot1, from three platted lots, namely Lots F, G, and H.
- 5. Lots F, G, and H are currently vacant, undeveloped lots. The applicant desires to construct a multi-family building on Lot I, consistent with the Deer Valley MPD and subject to an approved Conditional Use Permit
- 6. These Lots are currently utilized as temporary parking for Silver Lake Village and Deer Valley Resort. The parking is roughly paved and not striped and depending on the level of parking management can accommodate 60 to 100 vehicles.
- 7. Per the existing plat, Lot D consists of 10,082 sf of fee simple lot area and 5,122 sf of pedestrian and skier circulation and easement area. Lot D is amended to reflect the as-built condition of the building by increasing the skier and pedestrian circulation easement by 749 sf and decreasing the fee simple area by the same amount. An easement for the bridge connection is proposed on a portion of Lots D and I and over Sterling Court. Amending Lot D will result in (23/33/sf of fee simple area and 5,871 stof skier easement.
- 8. Per the existing plat Lot F consists of 8,766 sf of fee simple area and 6,622 sf of pedestrian and skier circulation and easement area,
- 9. Per the existing plat Lot G consists of 7,772 sf of the simple area and 8,581 sf of pedestrian and skier circulation and easement area
- 10. Per the existing plat Lot H consists of 7,879 st of fee simple area and 11,166 sf of pedestrian and skier circulation and easement area.
- 11. Lot I is proposed to consist of 50,786 sf (1) if acres with platted utility and access easement areas.
- 12. The fee simple areas of Lots F, \mathfrak{S} and H are to be owned by the applicant. Transfer of ownership of the easement areas around Lots F, G, and b was approved by the Silver Lake Village Owner's Association on June 3, 2016. Easement area around Lot D will continue to be owned by the Silver Lake Village Owner's Association.
- 13. A condominium plat kňown as Mount Cervin Villas, was recorded on Lot F, as Phase 2 of the existing Mount Cervin Condominiums, which were constructed on Lot E. Lot E is not part of this plat amendment. Mount Cervin Villas on Lot F, owned by the applicant, were not constructed
- 14. The applicant will vacate the Mount Cervin Villas condominium plat on Lot F (which they also have title to) with recordation of this plat amendment or with recordation of a new condominium plat for the Goldener Hirsch Inn CUP
- 15. A condominium plat for the multi-unit residential building proposed on Lot I. subject to the Goldener Hirsch Inn CUP, is required prior to individual sale of any units.
- 16. A condominium plat, known as Golden Deer Condominiums, was recorded on Lot D, as the existing Goldener Hirsch Inn. The condominium plat was amended in 2007 to add 272 sf to the restaurant. A second amended Golden Deer Condominium plat will be submitted for review and approval to memorialize amendments proposed with the Goldener Hirsch an Conditional Use Permit. including converting two existing residential units (843 sf) into common area to

G-3

- accommodate the proposed bridge connection to the multi-unit residential building proposed on Lots F, G, and H.
 - 17. The plat amendment combines Łots F, G, and H, and the associated pedestrian and skier circulation easement areas, into one (1) 1.166 acre (50,786sf) lot of record, to be known as Lot I and associated utility, skier and pedestrian circulation easement areas.

- 18. The plat amendment provides a bridge easement for the proposed bridge connecting Lot D to proposed Lot I across Sterling Court, a private street.
- 19. There are no minimum or maximum lot sizes in the RD District.

- 20. Silver Lake Village No. 1 Subdivision was approved by City Council on April 20. 1989 and recorded at Summit County on June 21, 1989.
- 21. Re-Subdivision of Lots No. 1 and No. 2 Silver Lake Village No. 1 Subdivision was approved by City Council on October 5, 1989 and recorded at Summit County on November 8, 1989.
- 22. Multi-family buildings are allowed in the RD District, subject to requirements of the Deer Valley MPD, as amended.
- 23. Access to the property is from Royal Street East, a public street, and Sterling Court, a private street.
- 24. Public utility and access easements, as required by the City Engineer and other service providers consistent with the final utility plan for the Goldener Hirsch Inn Conditional Use Permit shall be shown on the plat prior to recordation.
- 25. The final mylar plat is required to be signed by the Snyderville Basin Water Reclamation District to ensure that requirements of the District are addressed prior to plat recordation.
- 26. Snow storage area is required along Royal Street East due to the possibility of large amounts of snowfall in this location.
- 27. All findings within the Analysis section and the recitals above are incorporated herein as findings of factor

Conclusions of Law:

- 1. There is good cause for this plat amendment.
- The plat amendment is consistent with the Park City Land Management Code, the Deer Valley MPD, and applicable State law regarding plat amendments.
- Neither the public nor any person will be materially injured by the proposed plat
- 4. Approval of the plat amendment, subject to the conditions stated below, does not adversely affect the health, safety and welfare of the citizens of Park City.

Conditions of Approval:

- The City Attorney and City Engineer will review and approve the final form and content of the plat for compliance with State law, the Land Management Code. and the conditions of approval, prior to recordation of the plat.
- 2. The applicant will record the plat at the County within one year from the date of City Council approval. If the plat is not recorded within one (1) years' time, this approval for the plat will be void, unless a request for an extension is made in writing prior to expiration and an extension is granted by the City Council.

A ten foot (10') wide public snow storage easement is required along the Royal Street East frontage of the property and shall be shown on the plat prior to recordation.

- 4. Easements, as required by the City Engineer and other utility service providers. and consistent with the final approved utility plan for the Goldener Hirsch Inn Conditional Use Remit, shall be shown on the plat prior to recordation, including but not limited to placement of utility structures, boxes and transformers, storm water detention, and requirements of an approved fire plan.
- 5. Modified 13-D fire sprinklers are required per the Chief Building Official and shall be noted on the plat.
- 6. All requirements of the Snyderville Basin Water Reclamation District shall be satisfied prior to recordation of the plat and/or noted on the plat.
- Utility structures such as ground sleeves and transformers and other dry utility boxes must be located on the Lot of within easement areas on the property.
- The final utility plan must address storm water detention on the Lot, or within the easement areas.

SECTION 2. EFFECTIVE DATE. This Ordinance shall take effect upon publication.

PASSED AND ADOPTED this 15th day of December, 2016

PARK CITY MUNICIPAL CORPORATION

Jack Thomas, MAYOR

ATTEST:


Michelle Kellogg City Recorder


CORPORATE Seal


APPROVED AS TO FORM

Mark Harrington, City Attorney

Exhibit A- Proposed plat







Tax Serial Nos. GHC-1, GHC-2, GHC-3, GHC-4, GHC-211, GHC-212, GHC-213, GHC-214, GHC-221, GHC-222, GHC-223, GHC-224, GHC-311, GHC-312, GHC-313, GHC-314, GHC-321, GHC-322, GHC-323, GHC-324, GHC-325, GHC-326, GHC-411, GHC-412, GHC-413, GHC-414, GHC-421, GHC-422, GHC-423, GHC-424, GHC-425, GHC-426, GHC-511, GHC-512, GHC-513, GHC-514, GHC-520, GHC-521, GHC-522, GHC-523, GHC-524, GHC-525, GHC-526,

SLV-RE-D-2AM

United Red Copy of the Market of the Copy of the Copy