When recorded, return to: Sun Hill Homes, LC 2240 W Sunbrook Drive Saint George UT 84770



THIRD AMENDMENT TO THE SECOND AMENDMENT TO AND RESTATEMENT OF THE MASTER DECLARATION OF COVENANTS CONDITIONS AND RESTRICTIONS OF SUNBROOK COMMUNITIES

THIS THIRD AMENMDENT TO THE SECOND AMENDMENT TO AND RESTATEMENT OF THE MASTER DECLARATION OF COVENANTS CONDITIONS AND RESTRICTIONS OF SUNBROOK COMMUNITIES ("Third Amendment") is made and executed this ______ day of ______ 2009, and affects the following described property:

See Exhibit A attached hereto and incorporated herein by this reference SEE PAGE 3 FOR TAX I.D. NOS.

This Third Amendment is made pursuant to Section 14.4 of the SECOND AMENDMENT TO AND RESTATEMENT OF THE MASTER DECLARATION OF COVENANTS CONDITIONS AND RESTRICTIONS OF SUNBROOK COMMUNITIES (hereafter "Master Declaration"), which was recorded on the 31st day of March, 2003, as Entry No 00811390, in Book 1533, at pages 2473-2520A in the records of Washington County and which was subsequently amended by the SECOND AMENDMENT TO THE SECOND AMENDMENT TO AND RESTATEMENT OF THE MASTER DECLARATION OF COVENANTS CONDITIONS AND RESTRICTIONS OF SUNBROOK COMMUNITIES (hereinafter "Second Amendment"), which Second Amendment was recorded on the 15th day of June, 2005, as Entry No. 00951499, in Book 1755, at Pages 1266 – 1296 in the records of Washington County.

WHEREFORE, pursuant to its unilateral amendment authority, Declarant, Sun Hill Homes, L.C., a Utah limited liability company and holder of Class B membership status, hereby amends the Master Declaration and/or Second Amendment thereto as follows:

ABTICLE 8 of the Master Declaration is hereby wholly stricken, amended, and restated to provide as follows:

Section 8.1. Exterior Maintenance by Owner of the Structure. Each Owner shall be responsible for maintenance to the exterior of the Unit/structure owned. The Directors shall, however, in the default of the Owner to perform maintenance which is the Owner's responsibility, and after two-thirds (2/3) vote, and after ten (10) days written notice (which notice shall not be required in the event of emergency or hyperbolic for the owner of the event of emergency or 1 Juno Hild Ial threat to life, health, property or safety), provide exterior maintenance upon each Unit. The cost of such maintenance shall be assessed against the Lot and or Unit.

Section 8.2. Exterior Maintenance by Association of Homeowner's Yards and <u>Common Areas.</u> The Association shall be responsible for maintaining the limited common area and the front, side, and rear yards of every individual unit, including, but not limited to, lawn and garden maintenance and weeding. The costs of such maintenance shall be part of each homeowner's Homeowner Association Dues and may be collected monthly, quarterly, or annually, The rates for such landscape maintenance shall be fixed at a uniform rate for all Units within the particular Neighborhood to be serviced and may be adjusted by the Board at the Board's discretion. An addition, the Association shall be responsible for maintenance upon the Common Area, the Limited Common Area which is not adjacent to any lot, and the area of any Lot outside the walls of the Unit which is of the same character as surrounding Common or Limited Common Area. The cost of such maintenance shall be a common expense. Each owner shall be responsible for sprinkler repairs and out-of-warranty plant replacements on their property.

MOSE

Unofficite

Section 8.3. Access at Reasonable Hours. For the sole purpose of performing the maintenance required by this Article, the Association, through its duly authorized agents or employees, shall have the right, after reasonable notice to the Owner, to enter upon any Lot or Limited Common Area at reasonable hours.

Section 8.4. Alteration of Certain Maintenance Duties by Rule. The duty of maintenance for the area of a Lot outside the wall of the Unit, and the Limited Common Areas adjacent and appurtenant to the Units may be altered by Rule of the Association.

RTICLE 9, SECTION 9.7 of the Master Declaration is hereby wholly stricken, amended and restated to provide as follows:

Section 9.7. Any inoperable motor vehicle parked in an area visible from any street or any operable motor vehicle which remains parked on any street in the Project for a continuous time period of over 72 hours shall be subject to removal by Association, at the vehicle owner's expense. Any expense incurred by the Association in connection with the removal of any vehicle shall be paid to the Association by the owner of the vehicle upon demand by the Association. Any such expense to be paid to the Association shall be in addition to any fines levied pursuant to Section 141 of these covenants. If the vehicle is owned by an Owner, any amounts payable to the Association shall be secured by the Unit and the Association may enforce collection of said amounts in the same manner provided for in this declaration for the collection of assessments.

If parking spaces are designated on the Plat with numbers corresponding to Unit numbers, each such space is for the exclusive use of the Owner with the UNOFFICIAL corresponding number. If parking areas are not designated on the Plat with humbers, the Directors may assign vehicle parking space for each Owner, if

2

08/05/2009 10:20:07 AM 20090030375 Rage 3 of 35 Washington County applicable. Parking within the Properties is for parking of motor vehicles actually used by the Owner and Owner's immediate family or guests for personal use and not for commercial use. Recreational vehicles, boats, travel trailers and similar property may not be parked within the Properties for more than 24 hours. All other sections of the Master Declaration and the Second Amendment not specifically amended hereby shall remain unchanged and in full force and effect." WITNESS WHEREOF, the undersigned, being the Declarant, has hereunto set its hand 14 Th day of 2009. DECLARANT SUN HILL HOMES, Menlo F. Smith County of On this 14 day of $\underline{\vee \mu \lambda \gamma}_2$ 2009, before me personally appeared Menlo F. Smith whose identity is personally known to me or proved to me on the basis of satisfactory evidence, and who, being by me duly sworn (or affirmed), did say that he is the Principal of Sun Hill Homes, L.C., a Utah limited liability company and that the foregoing document was signed by him on behalf of that Company by proper authority and he acknowledged before me that the Company executed the document and the document was the act of the Company for its stated purpose. CO^{QÉ} 4063021 Address: 548 Lemonerook Wr. Belever NOTARY PUBLIC My Commission expires KATHRYN V. RUZICKA Notary Public - Notary Seal-State of Missouri Commissioned for St. Louis County My Commission Expires: Oct. 18, 2012 COMMISSION #08490180 SG-6-2-21-2220; SG-6-2-22-347; SG-6-2-22-3420; ≪TAX°I.D. NCS: \$Ğ-6-2-22-3341; SG-6-2-2X (2)20; SG-6-2-27-213; SG-6-2-27-231; SG-6-2-27-232 SG-6-2-27-233; SG-6-2-27-234; SG-6-2-27-332; SG-6-2-27-425; SG-6-2-27-426; SG-6-2-28-113; SG-6-2-28-115; SG-6-2-28-116; SG-6-2-28-117; SG-6-2-28-24 SG-6-2-28-11210; SG-6-2-34-1015; SG-6-2-34-10121. MOGHICIAN COR MONTO INCOM 3

20090030375 08/05/2009 10:20:07 AM Page 4 of 35 Washington County S CO

PROPERTY DESCRIPTION

FXHII

ircel 1

Beginning at the Southwest corner of Section 22, a BLM Brass Cap, Township 42 South, Range 16 West of the Sall Lake Base and Meridian, and running thence South 44" 43" 11" East 333.00 feel; Thence North 44" 22' 21" East, 365.16 (cet, Thence North 17" 21' 14" West, 337.80 feet; Thence South 63" 10' 45" West, 585,00 feet; Thence South 58" 06' 10" East, 156.83 feet to the point of beginning.

Parcel 2

Beginning at a point North 89° 24 02° East, 720.52 feet along Section line and North 00° 00' 00" East, 495.28 feet from the Southwest corner of Section 22, 11 M Brass Car, Township 12 South, Range 16 West of the Salt Lake Base and Meridian, and running thence North 51" 33' 45" East, 32.84 feet, Thence South 27" 08' 13" East, 186.14 feet; Thence South 72' 19 18" West, 62.27 feet, mence North 17" 21' 14" West, 179.98 feet to the point of beginning.

Parcel 3

Beginning at a point North 01° 01° 16° West, 291.87 feet along the Section line and North 90° 00 00 West, 350.12 feet from the Southwest corner of Section 22, a BLM Brass Cap, Township 42 South, Range 16 West of the Salt Lake Base and Meridian, and running thence North 61° 22° 24" East, 788 50 feet; Thence North 72° 38° 26" East, 391.15 feet; Thence North 52° 14' 43." West, 257.50 feet; Thence South 89° 51' 47" West, 523.36 feet to the West Line of Section 22, said Township and Range; Thence North 01. 01. 16" West, 381,135 feet along said Section line, Frence North 89* 13' 15" West, 1226.16 feet; Thence South 01 00 19" East, 1284.80 feet to the South Line of Section 24, will Township and Range; Thence North 89" 43' 45" East) 373.16 feet along said Section line; Thence South 00" 07' 54" West, 705.00 feet; Thence North 72" 38' 46" East, 344.82 Net; Thence North 00" 07" 53" East, 31.96 feet; Thence North 59" 04' 28" East, 115.03 feet; Thence North 05" 30" 30" West, 25.04 feet; Thence North 51,º 58' 16" East, 222.38 feet; Thence North 36° 59' 09" West, 259.64 feet; Thence North 44" 56' 32" East, 220.57 feet; Thence North. 00' 00" East, 222.00 feet to the NO ON

Point of Beginning.

20090030375 08/05/2009 10:20:07 AM Rage 5 of 35 Washington County

Parcel 4 _ (

Beginning at a point South 00° 09' 37" East, 1096.83 feet along the Section line from the True Northwest corner of Section 27, Township 42 South. Range 16 West of the Salt Lake Base and Meridian, and running thence North 89° 56' 57" West, 221.00 feet; Thence South 00° 09' 37° East, 178.93 feet to the 1/16 Line of Section 28, said Township and Range; Thence North 89° 56' 57" West, 616.96 feet along said 1/16 Line; Thence North 00° 03' 03" East, 588.49 feet; Thence South 89° 52' 07° East, 136.03 feet; Thence South 54° 46' 25" East, 466.65 feet; Thence North 66° 19' 28° East, 723.89 feet; Thence North 86° 31' 13" East, 320.33 feet; Thence North 69° 05' 15" East, 295.54 feet; Thence South 02° 15' 46" East, 760.43 feet to the 1/16 Line of Section 27, said Township and Range; Thence South 02° 15' 46" East, 760.43 feet to the 1/16 Line of Section 27, said Township and Range; Thence South 39° 45' 06 West, 967.72 feet to the West Line of Section 27; Thence North 60° 09' 37" West, 207.59 feet along raid Section Line to the Point of Beginning.

Parcel 5

Beginning at a point North 00°09'37" West, 1,396.60 feet along the Section line and North 90°00'00" East, 1,102.37 feet from the West 1/4 Corner of Section 27, Township 42 South, Range 16 West of the Salt Lake Base and Meridian, said point being on the North Line of Sunbrook Drive, an 80.00 foot wide public street and running thence North 49°29'47 East, 128.52 feet; thence North 39°38'47" East, 144.49 feet to a point on the West Line of Emeraude Drive a 66.00 foot wide public street; thence along said Emeraude Drive as follows, South 10°56'13" East, 56.33 feet to the point of curvature of a 370.00 foot radius curve; thence curving to the right 133.14 feet along the are of said curve through a central angle of 20°37'00"; thence South 09°38'12" West, 5.25 feet to the point of curvature of a 25.00 foot radius curve; thence curving to the right 37.76 feet along the arc of said curve through a central angle of 86°32'41" to a point on the North line of Sunbrook Drive; thence North 83°49'07" West, 174.85 feet along said Sunbrook Drive to the Point of Beginning.

20090030375 08/05/2009 10:20:07 AM Page 6 of 35 Washington County

Parcel 6

 \mathbb{C}^n

Beginning at point North 00*09'37" West, 1,657.27 feet along the Section line and North 90"00'00" East, 1,347.49 feet from the West 1/4 Corner of Section 27; Township 42 South, Range 16 West of the Salt Lake Base and Meridian, said point being on the East Line of Emeraude Drive a 66.00 foot wide public street; thence North 36"11'47" East, 175.97 feet to the a point on the Sunbrook Golf Course Boundary; thence along said Golf Course Boundary as follows, South 10"33"14" East, 444.44 feet; thence South 48" [70] West, 26.07 feet to the point of curvature of a non-tangent 681.60 foot radius curve, the radius point of which bears North 48*16'56" East; Gence curving to the left 121.16 feet along the arc of said curve through a central angle of 10*1106" to a point on the North Line of Sunbrook, Drive; thence along and Sunbrook Drive as tollows, North 61*43'58" West 94:57 feet to the point of curvature of a 605.00 foot radius curve; thence curving to the ter 140.97 feet along the arc of said curve through a central angle of 13°21'03" to a point on the West Line of Emeraude Prive and the a point of reverse curvature of a 25.00 foot radius curve; thence curving to the right 36.97 feet along the arc of said curve through a central angle of 84*43*04*; thence along said Emeraude Drive as follows, North 09*38'12" East, 5.54 feet to the a point of curvature of a 436.00 foot adius curve; thence curving to the lett 156.86 feet along the arc of said curve through a central angle of 20*36'48"; thence North 10*56'13" West, 110.73 feet to the Point of Beginning.

Parcel 7

k.

Beginning at a point North 00°09'37° West, 1.077,93 feet along the Section Line and North 90°00'00° East, 2,048.25 feet from the West 1/4 Corner of Section 27, Township 42 South, Range 16 West, Salt Lake Base & Meridian and running thence South 49°57'44° East, 418.67 feet to a point on the Center Section Line; thence South 00°57'03° West, 424.98 feet along said Center Section Line to a point on the North Line of Sunbrook Drive an 80.00 foot wide public street, said point being on a 524.02 foot radius non-tangent curve, the radius point of which bears North 49°21'28° East; thence along said public street as follows; curving to the right 204.58 feet through a central angle of 22°22'05°; thence North 18°16'27° West, 220.72 feet to the point of curvature of a 541.86 foot radius curve; thence curving to the left 331.14 feet along the arc of said curve through a central angle of 35°00'52°; thence departing Sunbrook Drive North 36°42'42° East, 53.87 feet to the Point of Beginning.

AL COR

Parcel 8

Beginning at the West 1/4 Corner of Section 27, Township 42 South, Range 16 West, Salt Lake Base & Meridian and running thence North 89°58'26" West. 221.80 icet along the Center Section Line; thence North 00°09'37" West, 1,315.09 feet; thence South 89°56'57 East, 221.80 feet to the West Line of said Section 27; thence South 00°09'37" East, 10.62 feet along said section line to the 1/16 Corners Unence North 89*45'06" East, 1001.95 feet along the 1/16 line: thence North 48"37'47" Est, 24.62 feet to a point on une South Line of Sunbrook Drive ar 80.00 foot wide public street; thence along said public street as follows: South 83*49'07" East 268.43 feet to the point of curvature of a 525.00 foot redius curve; thence curving to the right 202.39 feet along the arc of said curve through a central angle of 22"05'18"; thence South 61 44 49" East, 267.16 feet; thence departing Supprook Drive along the Sunbrook Coll Course Boundary as follows: South 85"39'24" West, 396.93 feet; thence North 80"52"11" West, 850.78 feet; thence South 85*10'58" West, 480.23 feet to the West Section Line of said Section 27; thence South 00°09'37" East, 105.00 feet along said section line; thence South 47°44'48" East, 544.79 feet; thence South 81*02'40" East, 1,113.53 feet; thence North 66*20'45" East, 661.71 feet to a point on the South Line of said-Sunbrook Drive, said point also being on a 461.86 foot radius curve, the radius point of which bears South 64.36'25" West; thence departing said golf course boundary along the south line of Sunbrook Drive as follows: 57.39 feet along the arc of said curve through a central angle of 07"07'08"; thence South 18:16:27 East, 208.52 feet to the point of curvature of a 25.00 foot radius curve; thence curving to the right 37.77 feet along the are of said curve through a central angle of 86"33'45"; thence South 68"16'43" West 4.87 feet; thence South 21"43" Fast, 50.00 feet; thence North 68"16'43" East, 4.99 (cer to the point of curvature of a 25.00 foot radius curve; thence curving to the right 37.28 feet along the arc of said curve through a central angle of 85°26'26" to a point of reverse curvature of 604.02 foot radius curve, the radius point of which bears South 63*43'09" West; thence curving to the left 240.25 feet along the arc of said curve through a central angle of 22.47.22" to a point on the center section line; thence departing gaid Sunbrook Drive South 00*57'03" East; 1,110.53 feet along said center section line; thence South 89*50'58" West, 2,392.13 feet to the West Kine of said Section 27; thence North 00"04"17" West, 851.02 feet to the Point of Beginning. Containing 94.361 acres.

Parcel 9

Beginning at a point South 00°09'37" East, 799.61 feet long the West Section Line and North 90°00'00" East, 1,337.97 feet from the True Northwest Corner of Section 27, Township 42 South, Range 16 West, Salt Lake Base and Meridian, and running thence North 87°44'14" East, 113.39 feet; thence South 02°15'46" East, 14.42 feet; thence South 36°11'47" West, 176.24 feet to a point on a 330.89 foot radius curve the radius point of which bears North 79°03'47" East; thence curving to the left 50.09 feet along the arc of said curve through a central angle of 08°40'27"; thence North 02°15'46" West, 102.51 feet to the point of beginning. Containing 0.222 acres.

20090030375 08/05/2009 10:20:07 AM Page 8 of 35 Washington County

ĊÓ

COR

Parcel 10

Beginning at a point South 00°09'37" East, 1,095.45 feet along the West Section Line and North 90°00'00" East, 1,228.01 feet from the True Northwest Corner of Section 27, Township 42 South, Range 16 West, Salt Lake Base & Meridian, and running thence North 16°00'40" West, 69.35 feet; thence North 79°03'47" East, 90.17 feet; thence South 39°38'46" West, 108.78 feet to the point of beginning. Containing 0.071 acres.

Parcel II

BEGIL NING at a point on the West right-of-way line of Dixie Downs Road, said point being N 0*46'03" Walong section line 641.95 feet and N 90° 0'00" E 30.35 feet from the East 1/4 corner of Section 27, Township 42 South, Range 16 West of the Salt Lake Base and Meridian and running thence N 53*49'31" W 37.80 feet to the East line of said Section 27; Thence N 0*46'03" W along said section line 330.66 feet; Thence S 82*46'03" E 180.10 feet to the West right-of-way line of Dixie Downs Road; Thence S 23*31'06" W along said West right-of-way line 360:19 feet to the point of beginning.

Parcel No. 12

્િં

Beginning at the South 1/4 corner of Section 27, Township 42 South, Range 16 West of the Salt Lake Base and Meridian and running thence North 89" 59' 34" East 242.77 feet along the Section Line to the North 1/4 corner of Section 34, of said Township and Range Thence South 89" 31: 30" East 1087.21 feet along the Section Line; Thence North 00" 52' 03" West 2025.61 feet to a point on the Sunbrook Golf Course boundary line; Thence along said Golf Course boundary line as follows: South 89° 07' 57" West 65.00 feet; Thence South 00° 52' 03" East 160.37 feet; Thence South 68, 38, 12" West 614.99 feet; Thence South 00" 00" East 86.00 feet; Thence South 44° 41' 25 East 392.45 feet; Thence South \$9° 02' 10* East 186.59 feet; Thence South 00° 56' (8) East 875.61 feet; Thence North 89° 31' 30" West 205.21 feet; Thence North 84 . 24 08" West 200.00 feet; Thence North 74 . 09' 152" West 200.00 feet; Thence North 63 "35" 28" West 200.00 feet; Thence North 53" 41' 03" West 200.00 feet; Thence North 39 30' 39" West 164.04 feet; Thence North 29" 00" OO". West 126.46 feet to the point of curvature of a 210.17 foot radius curve, concave to the Northeast, Thence Northwesterly 102.89 feet zlong the arc of said curve through a central angle of 28" 02' 57" to a point on the North-South Center Section line of said Section 27; Thence South 00* 57' 03" East 912.37 feet along said Center Section line to the South 1/4 corner of said Section 27 and the point of beginning. Parcel No. I contains 23.897 acres.

20090030375 08/05/2009 10:20:07 AM Page 9 of 35 Washington County

Parcel No. 13

Beginning at a point North 00° 57' 03" West 1152.37 feet along the North-South Center Section line and North 89" 02 37" East 10.00 feet from the South 1/4 corner of Section 27, Township 42 South, Range 16 West of the Salt Lake Base and Meridian, said point is on the Sunbrook Golf Course boundary line and running thence along the said Golf Course boundary line as follows: south 00° 57' 03" East 240.00 feet to the point of curvature of a 200.17 foot radius curve, concave to the Northeast; Thence Southeasterly 97.99 feet along the are of said curve through a central angle of 28" 02' 57" to the point of tangency; Thence South 29" 00' 00" East 126.39 feet; Thence South 39° 33' 54" East 120.00 feet; Thence North 60° 30' 00" East 82.00 feet; Thence South 85" 02' 20" East 555.05 feet; Thence North 63" 13' 57" East 126.56 feet; Thence North 08* 11' 05" West 147.50 feet; Thence Noi ... 27* 53' 50" West 173.12 feet; Thence North 40° 28' 49" West 565.32 feet; Thence North 19" 12 14" East 94,24 feet; Thence North 02* 01' 00" West 142.09 feet; Thence North 14* 02' 10" East 111.32 feet; Thence North 30° 45' 15" East 18.12 feet; Thence North 26" 18' 22" West 176.17 feet; Thence South 14" 11' 06" West 206 (4) icet; Thence South 06" 04' 21" West 283.59 feet; Thence South 09" 31" 20" West 314, 33 Neet; Thence South 80" 20" 24" West 190.70 feet; Thence North 06" 47" 20" West 163 53 (zet; Thence South 49" 04' 00" West 85.84 feet to the point of curvature of a 42.51 foot radius curve, concave to the Southeast; Thence Southwesterly 37.1 Geet along the arc of said curve through a central angle of 50" 0." 03" to the point of tangeney and the point of beginning. Parcel No. 2 contains 11.529 acres.

*COS

20090030375 08/05/2009 10:20:07 AM Page 10 of 35 Washington County

Parcel No. 14

Beginning at a point on the North-South Center Section line North 00° 57' 03" West, 1152.37 feet from the South 1/4 corner of Section 27, Township 42 South, Range 16 West of the Salt Lake Base and Meridian and minning thence along said North-South Center Section Line North 00° 57' 03" West 1771.77 feet to a point on the South Right-of-Way line of Sunbrook Drive, an 80.00 foot wide public street, said point being on a 604.02 foot radius curve, concave to the Northeast, the radius point of which bears North 40° 55 27" East; Thence along said South Right-of Way line in the following six (6) courses: Southeasterly 72.21 feet along the arc of said curve through a central angle of 06° 50' 58" to a point of compound curvature of a 692.10 foot radius curve, concave to the Northeast, the radius point of which bears North 340 04' 49" East; Thence Southeasterly 247.75 feet along the arc of said curve through a central angle of 20. 30' 36" to the point of reverse curvature of a 25.00 foot radius curve, concave to the Southwest, the radius point of which bears South 13" 34' 13" West; Thence Easterly and Southerly 37.53 feet along the arc of said curve through a central angle of 86° 00' 06"; Thence South 80° 25' 41" East 50.00 feet to the point of curvature of a 25.00 radius curve, concave to the Southeast; Thence Northerly and Easterly 37.53 feet along the arc of said curve through a central angle of 86° 00' 06" to the point of reverse curvature of a 692.10 foot radius curve, concave to the North, the radius point of which bears North 05" 34' 25" East; Thence Northeasterly 156.92 feet along the are of said curve through a central angle of 12° 59' 25" to a point on the West boundary line of Sunbrook Golf Course Hole No 2 Thence leaving said South Right-of-Way line and following said Sunbrook Golf Course boundary line as follows: South 20 .7' 37" West 848. 13 feet; Thence South 05" 09' 26 West 556.25 feet; Thence South Qo" 47' 20" East 205.06 feet; Thence South 49° 04' 00" West 95.62 feet to the point of curvature of a 52.51 foot radius curve, concave to the Southeast; Thence Southwesterly 45.84 feet along the arc of said curve through a central angle of 50° 01' 03" to the North-South Center Section line and the point of beginning. Contains (897 acres.

Parcel No. 15

Beginning at a point on the South Right-of-Way fine of Sunbrook Drive, an 80.00 foot wide public street, said point being North 00* 46' 03. West 503.28 feet along the Section Line and North 90° 00° 00° West 377.44 feet from the East 1/4 corner of Section 27, Township 42 South, Range 16 West of the Salt Lake Base and Meridian, said point being on a 492.50 foot radius curve, concave to the Southeast, the radius point of which bears South 08° 35' 44° East; Thence running along the said South Right-of-Way line as follows: Thence southwesterly Thence running the arc of said curve through a central angle of 14° 54' 39° to the point of reverse curvature of a 540.00 foot radius curve, concave to the North, the radius point of which bears South 23° 30' 23° East; Thence Westerly 391.19 feet along the arc of said curve through a central angle of 41° 30' 23°; Thence North 72° 00' 60° West 238.51 feet to the point of curvature of a 541.50 foot radius curve, concave to the Southwest; Thence Northwesterly 15.43 curvature of a 541.50 foot radius curve, concave to the Southwest; Thence Northwesterly 15.43 curvature of a 541.50 foot radius curve, concave to the Southwest; Thence Northwesterly 15.43 curvature of a 541.50 foot radius curve, concave to the Southwest; Thence Northwesterly 15.43 curvature of a 542.500 foot radius curve, concave to the Southwest; Thence Northwesterly 15.43 20090030375 08/05/2009 10:20:07 AM Page 11 of 35 Washington County

South 16" 16" West; Thence Northwesterly and Southwesterly 41.84 feet along the arc of said curve through a central angle of 95° 53' 56"; Thence South 10° 22' 20" West 4.42 feet; Thence North 79° 37' 40 West 50.00 feet; Thence North (0 22' 20" East 4.35 feet to the point of curvature of a 15,00 foot radius curve, concave to the Southwest; Thence Northwesterly 24.80 feet along the arc of said curve through a central angle of 94 • 43' 33" to the point of compound curvature of a 500.50 foot radius curve, concave to the South, the radius point of which bears South 05" 38' 47" West; Thence 140 22 feet along the arc of said curve through a central angle of 16" 03' 06" to the point of reverse survature of 250.00 foot fastius curve. concave to the Northwest, the radius point of which bears North 10° 24' 21 West; Thence Southwesterly 30.65 feet along the arc of said curve through a central angle of 07* 01* 25" to the point of reverse curvature of a 250.00 foot radius curve, concave to the Southeast, the radius point of which bears South 03° 22 56" East; Thence Southwesterly 89.64 feet along the arc of said curve through a central angle of 20° 32' 41" to the point of compound curvature of a 511.50 foot radius curve, concave to the Southeast, the radius point of which bears South 23. 55' 37" East; Thence Southwesterly 60.25 feet along the arc of said curve through a central angle of 06" 44' 48" from which the radius point bears South 30" 40' 25" East; Thence leaving said South Right-of-Way Line South 12* 29' 40" West 44.92 feet; Thence Horth 85* 00 20" West 48.00 feet to a point on said South Right-of-Way line, said point being on a 511.50 foot radius curve, concave to the Southeast, the radius point of which bears South 38 30 29" East; Thence along said South Right-of-Way line as follows: Southwesterly 21.16 feet along the arc of said curve through a central angle of 02* 22' 14"; Thence South 49* 07' 17" West 218.16 feet to the point of curvature of 692.10 foot radius curve, concave to the Northwest; Thence Southwesterly 163.53 feet along the arc ... said curve through a central angle of 13* 32' 17" to a point on the East boundary line of Sunbrook Golf Course Hole Ro 2, from which the radius point bears North 27° 20 26" West; Thence leaving said South Right-of-Way line and running along said Sunbrook Golf Course Boundary line as follows: South 24° 53' 50" West 216.09 feet; Thence South 15" 34" 08" West 158.00 feet; Thence South 16" 53' 37" West 423.25 det; Thence South 11' 06" West 155.06 feet; Thence South 26" 18' 22" East 190 Thece; Thence North 24" 32' 49" East 113.52 feet; Thence North 16" 47' 54" East 166.09 feet; Thence North 75 33' 57" East 293.20 feet; Thence Worth 09" 49' 09" East 255,00 feet; Thence North 34° 44' 35" Fast 150.90 feet; Thence North 90° 00' 00" East 104,70 feet; Thence South 02" 28' 30" West 107.50 feet to the point of curvature of a 325.00 foot radius curve, concave to the Northeast; Thence Southeasterly 159.91 feet along the arc of said curve through a central angle of 28" 11' 28" to the point of reverse curvature of a 275.00 foc, radius curve, concave to the Southwest, the radius point of which bears South 64. 17. 02. West; Thence Southeasterly 119.26 feet along the are of said curve through a central angle of 24° 50° 55" to the point of tangency; Thence North 89" 07' 57" East 50.00 feet to the point of curvature of a 325.00 foot radius curve, concave to the Southwest; Thence Northwesterly 140.95 feet along the arc of said curve through a central angle of 24° 50' 55" to the point of reverse curvature of a 275:00 foot radius curve, concave to the Northeast, the radius point of which years North 64" 17" 02" East; Thence Northwesterly 135.31 feet along the arc of said curve through a central angle of 28° 11' 28" to the point of tangency; Thence North 02" 28' 30" East 68.07 feet: Thence North 90" 00" 00" East 66.11 feet; Thence leaving said Goif Course Boundary North 00" 52"03" West 289.99 feet; Thence North 81° 00' 47" East 502.80 feet to a point on the Sunbrook Golf Course

20090030375 08/05/2009 10:20:07 AM Page 12 of 35 Washington County

Boundary line, Thence along said Golf Course Boundary line North 53" 10' 50" East 196.99' feet; Thence North 44" 08' 05" East 423.92 feet to the South Right-of-Way line of said Sunbrook Drive and the point of beginning. Parcel No. 4 contains 22.410 acres.

Parcel No. 16

Beginning at a point on the North Right-of-Way line of Suthrook Drive, an 80.00 foot wide public street, North 00 46' 03" West 602.64 feet along the Section line and North 90' 00' 000 West 313 46 feet from the East 1/4 corner of Section 27, Township 42 South, Range 16 West of the Salt Lake Base and Meridian, said point being on a 533.50 foot radius curve, concave to the Southeast, the radius point of which bears South 03° 44' 43" West, and running thence along said North Right-of-Way line as follows: Southwesterly 207.32 feet along the are of said curve through a central angle of 22° 15° 57° to the point of reverse curvature of a 460.00 foot radius curve, concave to the North, the radius point of which bears North 26" 00' 40" West; Thence Southwesterly and Northwesterly 333, 34 feet along the arc of said curve through a central angle of 44 * 00' 40" to the point of cangency; Thence North 72" 00' 00" West 238.51 feet to the point of curvature of a 591.50 foot radius curve, concave to the South. Thence Northwesterly and Southwesterly 431.28 feet along the arc of said curve through a central angle of 41* 46' B4 from which the radius point bears South 23" 46' 34" East Thence leaving said North Right of Way line North 12, 29. 40" East 51.26 feet; Thence North 82" 17' 40" East 200,00 feet; Thence South 879 48' 20" East 730.00 feet; Thence North 87" 03' 40" East 251.99 feet to a point on the Sunbrook Golf Course Boundary Hole No. 7; Thence along said golf Course Boundary South 01° 03' 14" East 37.31 feet to the North Right-of-Way line of said Sunbrook Drive and the point of beginning. Parcel No. 5 contains 1.869 acres.

Parcei 17

Beginning at a point on the South Line of Sunbrook Drive, an 80.00 foot wide public street, said point being North 0° 36° 03° West, 476.73 feet along the Section Line and North 90° 00' 00' West, 1528.70 feet from the East 1/4 Corner of Section 27, Township 42 South, Range 16 West, Salt Lake Base and Meridian, and running thence South 12° 29' 40° West, 44.92 feet; thence North 85° 00' 20° West, 48.00 feet to a point on the South Line of Sunbrook Drive and on a 511.50 foot radius curve, the radius point of which bears South 38° 30' 29° East; thence curving to the right along the arc of said curve 69.94 feet through a central angle of 7° 50' 04" to the point of beginning. Containing 1,124.54 square feet (0.026 acres).

20090030375 08/05/2009 10:20:07 AM Page 13 of 35 Washington County

Parcel 18

Beginning at a point North 89° 24' 02" East, 489.70 feet along the Section Line and North 00° 00° 00" East, 19.28 feet from the Southwest corner of Section 22, a BLM Brass Cap, Township 42 South: Range 16 West of the Salt Lake Base and Mendian, and running thence North 17 21' 14" West, 387 80 feet; Thence North 72° 38' 46" East, 363.00 feet; Thence South 17° 21' 14" East, 171.98 feet; Thence South 72° 19' 18" West, 89.18 feet; Thence South 29° 51' 32" West, 62.27) feet; Thence South 44° 22' 21" West, 326.22 feet to the point of beginning. Contains 2.337 acres.

Parcel 19

Beginning at a point North 01° 01' 16" West, 942.855 feet along the Section Line from the Southwest corner of Section 22, a BLM Brass Cap, Township 42 South, Range 16 West of the Salt Lake Base and Meridian, and running thence North 01° 01' 16" West, 1708.865 feet; Thence South 30° 08' 13" East, 1001.14 feet; Thence South 00°08' 13" East, 502 07 feet; Thence South 30° 08' 13" East, 105.65 feet; Thence North 62° 35' 47" East, 253.29 feet; Thence South 37° 07' 28" West, 179.80 feet; Thence North 65° 21' 47" East, 69.92 feet; Thence South 30° 53' 13" East, 265.85 feet; Thence North 65° 30' 47" East, 210.93 feet; Thence South 30° 53' 13" East, 265.85 feet; Thence North 56° 30' 47" East, 22.35 feet; Thence South 30° 16' 53" East, 88.48 feet; Thence North 60° 32' 47" East, 10.00 feet; Thence South 37° 36' 13" East, 265.85 feet; Thence North 60° 32' 47" East, 10.00 feet; Thence South 37° 36' 13" East, 215 ou feet; Thence South 59° 35' 48" West, 275.71 feet; Thence South 30° 24' 12" East, 215 ou feet; Thence South 59° 35' 48" West, 159.78 feet; Thence North 30° 24' 12" West, 30.00 feet; Thence South 68° 11' 50° West, 255.46 feet; Thence North 30° 24' 12" West, 30.00 feet; Thence South 68° 11' 50° West, 253.36 feet to the South 32° 14' 43" West; 257.50 feet; Thence South 89° 51' 47" West, 523.36 feet to the Section Line and the point of beginning. Contains 21.919 acres.

Parcel 20

Beginning at a point North 89° 24' 02° East, 940.27 feet along the Section Line and North 0° 00° East, 382.52 feet from the Southwest Corner of Section 22, Township 42 South, Range 16 West, Salt Lake Base and Meridian, and running thence North 30° 44' 14° West, 225.16 feet; thence North 51° 33' 45° West, 257.35 feet; thence North 30° 24' 12° West, 116.88 feet; thence North 59° 35' 48° East, 159.78 feet; South 30° 24' 12° East, 70.00 feet; thence South 70° 04' 06° East, 190.25 feet; thence South 09° 22' 20° East, 104.39 feet; thence South 70° 29' 21° East, 134.74 feet; thence South 49° 44' 42° East, 179.51 feet; thence South 87° 58' 36° East, 100.37 feet; thence North 62° 30' 47° East, 14.00 feet; thence South 74° 00' 39° East, 144.87 feet; thence South 60° 43' 55° East, 104.32 feet; thence South 22° 22' 06° West, 403.82 feet; thence South 52° 45' 55° West, 72.00 feet; thence South 90° 00' 00° West, 230.00 feet; thence North 62° 35° 44' 14° East 110.27 feet; thence South 52° 45' 55° West, 72.00 feet; thence South 90° 00' 00° West, 230.00 feet; thence North 62° 35° 44' 14° East 110.27 feet; thence South 31° 06' 12° West, 111.02 feet; thence North 30° 44' 14° West, 44.55 feet to the point of beginning. Containing 11.732 acres.

10

20090030375 08/05/2009 10:20:07 AM Page 14 of 35 Washington County

Parcel 21

Beginning at a point South 00.09'37" East along the Section Line 297.00 feet and North 90°00'00" West, 688.01 feet from the true Northwest corner of Section 28 common also to Section 27, Township 42 South, Range 16 West of the Salt Lake Base and Meridian, said point being on the boundary of the Sunbrook Golf Course and running thence along said golf course as follows South 36°39'09" East, 179.76 feet; thence South 54°46'25" East, 333.39 feet thence departing said golf course South 22°20'22" West 169.87 feet to a point on a 175.00 foor radius curve, the radius point of which bears North 22°20'22" East; thence curving to the left 51.58 feet along the are of said curve through a central angle of 16°53'12"; thence departing said curve South 05°27'10" West, 110.00 feet; thence South 84°32'50" East, 94.58 feet; thence North 66°19'28" West, 87.10 feet; thence North 54°46'25" West, 466.65 feet; thence North 59°52'07" West, 136.03 feet; thence South 00°03'03" West, 588.49 feet to a point on the 1/16 section line; thence North 89°56'57" West, 125.17 feet along said 1/16 section line; thence North 60°03'03" West, 22.38 feet to a point on the golf course south 05°30'30" West, 25.04 feet; thence North 51°58'16" East, 222.38 feet to a point on the golf course boundary and the Point of Beginning. Contains 62'31 acres.

Parcel 22

Beginning at a point South 00°09'37" East, 953.19 feet along the West Section Line and North 90°00'00" East, 1346.29 feet from the true Northwest Corner of Section 27, Township 42 South, Range 16 West of the Salt Lake Base and Meridian, said point being the Northeast Corner of a 66.00 foot wide Public Street, Emeraud Drive, dedicated for public use by a "Declaration of Dedication" in favor of St. George City, Recorded

Page Book at Entry No. replacing an earlier recording at Entry No. 398842, Book 639, Page 550; and running thence along said public street in the following two (2) courses: Soun. 36*11'47" West, 176 feet; South 39*38'47" West, 75.98 feet; thence South 79*03'47" West, 90.17 feet; thence North 63*32'57" West, 616.62 feet; thence South 27"01'51" West, 195.31 feet; thence South 23*40*33* East, 9.99 feet; thence South 66*19'28* West, 284.91 feet; thence North 84*32'50* West, 94.58 feet; thence North 05°27'10" East, 110.0 feet to a point on a 175.00 foot radius curve, to radius point of which Dears North 05*27'10"; thence Northwesterly 51.58 feet along the are of said curve, concave to the Northeas: through a central angle of 16*53'12"; thence North 22*20'22" East, 169.87 feet to a point on the Sunbrook Golf Course Boundary; thence along said Golf Course Boundary as follows: South 54 46 25" East, 13.35 feet; thence North 66" 19'28" East, 129.20 feet; thence North 27"01'51" East, 188.00 feet; thence North 63"62"57" East, 406.27 (Bet; thence North 49"10'38" East, 179.24 feet; thence North 72"38"46" East 167.44 feet, thence North 89*40'00" East, 525.32 feet; thence North 42*07'30* East, 89.53 feet; thenee North 00°00'00" East, 8.82 feet, thence North 67°55'22" East \$6.35 feet; thence

North 90°00'00" East, 197.77 feet; thence South 05°02'59" East, 380.29 feet; thence South 02°15'46" East, 442.78 feet; thence departing said Gold Course Boundary South 87°44'14" West, 113.39 feet; thence South 02°15'46" East, 102.51 feet to the point of curvature of a 330.89 foot radius curve; thence Southeasterly 50.09 feet alon, the arc of said curve, concave to the Northeast through a central angle of 08°40'27" to the point of beginning.

Parcel 23

Beginning at a point North 89° 24° 02° East, 746.25 feet along the Section Line and North 00° 00° East, 515.43 feet from the Southwest corner of Section 22, a BLM Brass Cap, Township 42 South, Range 16 West of the Salt Lake Base and Meridian, and running thence North 51° 33' 45° East, 110.72 feet; Thence South 19° 42' 13° East, 51.49 feet; Thence South 30° 44' 13° East, 175.95 feet; Thence South 72° 19° 18° West, 114.52 feet; Thence North 27° 08' 13° West, 186.14 feet to the point of beginning. Contains 0.505 acres.

Parcel 24 -

Beginning at a point South 0° 57 03" East, 1,303.57 feet ale: , the Center Section Line and North 90° 00' 00" West, 336.84 feet from the North Quarter Corner of Section 27, Township 42 South, Range 16 West, of the Salt Lake Base and Meridian and running thence South 21° 48' 00" West, 113.00 feet, thence North 68° 12' 00" West, 147.00 feet; thence North 21° 48' 00" East, 113.00 feet, thence South 68° 12' 00" East, 147.00 feet to the point of beginning.

Parcel 25

Beginning at a point South 0°09'37" East, 623.48 feet along section line and North 90°00'00" East, 106.27 feet from the Northwest corner of Section 27, Township 42 South, Range 16 West, of the Salt Lake Base and ML idian, said point being on the South boundary of the Canyon View Ridge Subdivision and running thence along said subdivision as follows: North 63°32'57" East, 616.62 feet; thence North 89°40'00" East, 510.20 feet; thence South 0°15'50" West, 107.24 feet; thence South 2°15'46" East, 497.61 feet; thence South 16°00'40" East, 150.99 feet; thence departing said Subdivision South 39°38'-7" West, 43.24 feet; thence South 49°29'47" West, 145.00 feet; thence South 48°37'47" West, 116.73 thet to the one-sixteenth (1/16) line; thence South 89°45'06 West, 34.27 feet along said one sixteenth (1/16th); thence North 2°15'46" West, 760.43 feet; thence South 69°05'15" West, 295.55 feet; thence South 86°31'13" West, 320.33 feet; thence along said subdivision as follows: North 23°40'33" West, 9.99 feet; thence North 27°01'51" East, 195.31 feet to the point of bcb inning.



Parcel 26

Beginning at a point South 00° 57° 03° East. 2252.94 feet along the section line from the North Quarter corner of Section 27, Township 42 South, Range 16 West of the Salt Lake Base and Meridian and running thenee South 85° 00° 20° East, 307.00 feet; thence South 53° 53' 44° East, 132.35 feet; thence South 63° 26' 06° East, 259.38 feet; thence South 00° 00° 00° C0° East, East, 132.35 feet; thence South 63° 26' 06° East, 259.38 feet; thence South 00° 00° 00° 00° East, East, 132.35 feet; thence South 63° 26' 06° East, 259.38 feet; thence South 00° 00° 00° 00° East, East, 132.35 feet; thence South 63° 26' 06° East, 259.38 feet; thence South 00° 00° 00° 00° East, East, 132.35 feet; thence South 63° 26' 06° East, 259.38 feet; thence South 00° 00° 00° 00° East, East, 132.35 feet; thence South 63° 26' 06° East, 259.38 feet; thence South 00° 00° 00° 00° East, East, 132.35 feet; thence South 63° 26' 06° East, 259.38 feet; thence South 00° 00° 00° 00° East, 612.10 feet radius curve concave to the North the radius point which bears North 18° 30° 09° 612.10 feet radius curve concave to the North the radius point of compound curvature the arc of said curve through a central angle of 52° 41° 58° to the point of compound curvature of a 524.02 foot radius curve concave to the Northeast the radius point of which bears North 34° 04' 49° East; thence Northwesterly 139.73 feet along said Right-of-Way Line and the arc of vaid curve through a central angle of 15° 16' 40° to a point on the section line from which point said curve through a central angle of 15° 16' 40° to a point on the section line from which point west, 141.97 feet along the section line to the Point of Beginning.

LESS & EXCEPTING ANY PORTION OF THE ABOVE 26 PARCELS LYING WITHER THE SUBDIVISIONS NUMBERED AS PARCELS 27 THRU 45 BELOW.

CÓ

Coley

UNOFFICIENCOPN 20090030375 08/05/2009 10:20:07 AM Page 17 of 35 Washington County

JOHNCIPI CORN

UNOMICIEN COPN

official Color

ATION CORN

NOTHER DI CORN

Mofficial COPY

UNO TO CORN

PARCEL 27 Bellsera Townhomes at Sunbrook - Phase I - and IA

Cold A portion of land in the Northwest Quarter of Section 27, Township 42 South, Range 15 West, Salt Lake Base and Meridian, basis of rearing for the following description is North 00.1940" East between the East Quarter Corner and (the Northeast Corner of said section, grouns distances and bearings were used to create the following description:

NOTHERD! CORN

OFFICIENCORN

Michel Color

Ma

Beginning at point North 00'39'40" East 507.71 feet from the East Quarter Comer of Section 27. Township 42 South, Range 16 West Solt Lake Base and Meridian along the Section Line and North 90'00" (Wast 2798.34 feat to a point on a 604.02-loof radius curve, canceve to the Northeast radius point bears North 62"23"38" East, on the southerly right-of-way of Sunbrook Drive as shown on a Road Dedication and Utility Easement Plat of Sunbrook Dive', Entry Number 35997, located at the Road Dedication and Utility Easement Plat of Sunbrook Dive', Entry Number 35997. located at the Washington County Recorder's Office. State of Utah, thence following sold right-of-way of Sunbrook Drive with the following 7 courses, thence northwesterly along the arc of sold curve 29.04 feet through a central angle of 2'45'15' to a reverse curve; thence northwesterly and westerly 37.28 fest along the arc of a 25.00-foot radius curve concave to the acuthwest through a central angle of 85'2'26' Wast 4.99 feet; thence to the acuthwest through a central angle of 8'2'26' Wast 4.99 feet; thence to the west; thence northerly along, the arc of sold curve 37.77 feet through a central angle of 86'33'10'; thence North 16'50'44' Wast 92'28' feet departing sold right-of-way South 39'0'1'39' Wast 174.37 feet; thence North 74'06'05' West 178.92 feet in the solutherty howhere of a parcel of band award by the City of St. George (Sunbrook Gulf Course) departing sold right-of-way South 89/01'39" West 174.87 feet; thence North 74'05'05" West 176.92 fee lu the southerty boundary of a baroli of land awned by the City of St. Searce (Sunbrook Gulf Course) as recorded in Book 570 Page 545 in sold records's office; thence coinciden with sold parcel of land South 67'45'28" West 346 Mest; thence North 79'36'57" West 382.75 (set: thence departing sold parcel of land South (073'08" West 120.00 feet; thence South 13'56'00 West 35.06 feet to the beginning of a 20.00 feet non-langent curve concave to the Southwest; radius point bears South 10'23'03" West; thence south 79'36'57" East 35.00 feet to the beginning of a 20.00-feet radius non-tangent curve, concave to the southwest, radius point bears South 79'36'57" East; thence northeasterly ond southerst, radius point bears South 79'36'57" East; thence northeasterly ond southerst, radius point bears South 79'36'57" East; thence northeasterly 57" East 298.56 feet to the southwest, radius point bears of a 20.00-feet thence South 79'35'57" East 298.56 feet to the southwest and curve through a central angle of 90'00'00"; thence South 79'35'57" East 298.56 feet to the beginning of a 20.00-feet to go of 90'00'00"; thence South 79'35'57" East 298.56 feet to the beginning of a 20.00-feet to be beginning of a 20.00-feet to be beginning of a 20.00-feet to be southwest, radius point bears South 79'36'57" East 298.56 feet to be beginning of a 20.00-feet tradius core through a central angle of 90'00'00"; thence South 79'35'57" East 298.56 feet to the beginning of a 20.00-feet tradius angle of 90'00'00"; thence South 79'35'57" East 298.56 feet to the beginning of a 20.00-feet tradius angle of 90'00'00"; thence South 79'35'57" East 298.56 feet to the beginning of a 20.00-feet tradius angle of 90'00'00"; thence South 79'35'57" East 298.56 feet to the beginning of a 20.00-feet tradius angle of 90'00'00"; thence South 79'35'57" East 298.56 feet to the beginning of a 20.00-feet tradius angle of 90'00'00"; thence South 79'35'5 thence South 79'35'57" East 296.56 let to the beginning of a 200.00-foot radius curve conceve to the Cantains 6.189 acres.)

NOFFICIEN CONT

UNOCHICICAL CORN

MOMICIA MOGHCIAI CORN 20090030375 08/05/2009 10:20:07 AM Page 18 of 35 Washington County) () PARCEL 28 Bellsera Townhomes at Sunbrook – Phase 2 NON CORN EGAL DESCRIPTION Baginning at the northwest corner of "Bellsera Townhomes of Sunbrook" Phase I recorded by 20, 2001 as Entry Number 728719, Hashington County Official Records, said corner lies North 00°39'40" East 696.32 Test along the section line and North 90°00'00" Hest 3,916.37 feet from the east quarter corner of Socilion 27, Township 42 South, Range 16 West of the Salt Lake Base and Meridian and running thence coincident with the westerly boundary of said Phase 1 in the following two (2) courses: South 10°23'08" West 120.00 feet, theree South 13°34'30" West 35.00 feet; theree leaving said westerly boundary North 79.3657 Host 622.22 feet to the point of curvature of a 25.00 foot radio curve concave to the southeast, thence through a central angle of 106 10'00" southwesteriy 46.32 feet along the arc of said (curve to the point of tangency; thence South 05 46 57" East 1.88 feet; thence South 84 13'03" West 35 00 feet along 9 radial line to a point on the arc of a 20.00 foot radie curve concave to the southwest. there through a central angle of 3100051 northwesterly 16.41 test along the arc of said curve to the point of reverse curvature of a 35.00 foot radius curve concave to the east, thence through a central angle of 100 150 48" norther 100 100 feet along the arc of sald curve to a point on a radial 110 thence along sold radial line North 11 57 00" Hest 20.935 feet; thence North 10 23 03" East 120.82 feet to a point on the boundary line of Sunbrook Golf Course as described in that Marranty Deed Recorded August 20, 1990 as Entry Number 369940, said official records; thence coincident with said boundary South 79°36'57" East 720.00 feet to said northwest corner and point of beginning. Contains 2.603 acres. MOMICIAI COPY MOHICIEN CORN nofficial Color MONTHCHEN CORN , Official COPY Mofficial Color , Official COPY ICION CORN UNOMICIEN COPY UMOSTICIEI.COPY UNOFFICIAL COPY UMOSTICIEN COPM

20090030375 08/05/2009 10:20:07 AM Page 19 of 35 Washington County

PARCEL 29 Bridgewater Townhomes at Sunbrook

Beginning at a point North 8-1-10'34" East 10065 feel from the Southwest Corner of Section 22 Iounship 42 South, Range 16 West, Salt Lake Base and Meridian; and running thence South 45 47 45 West 133.83 test; thence South 24 26 46 Dest 94.24 feet; thence South 51°0651" West 95.26 feel hence South 89°03'48" West 99.85 feet; thence North 62°04'54" West 51.37 feet; thence North 11°17'41" East 69.80 feet; thence worth 42°50'39" Nest 109.52 feet; thence North 80*43'41" Hest 60.79 feet; thence North 39:00'51" West 189 35 feet; thence Horth 64"36'09" East \$85.00 Ret; thence South 55°39'21" Erry 30.57 feet; thence North 51 41 47" East 112.21 feet thence North 03 01 35" East 33 23 feet; thence North 74"04" East 144 +1 feet; thence North 51"41'47" East 436.59 feet; to a paint on the Hest Right-of-Hay the of Emeraud Drive a 60 foot wide public street; saw point also being a point on a 730.00 loct ratio curve concerve to the Newheast, the radius point which bears North 54'09'34" East thance turning along sold Right-of Way Line the following seven (7) courses Southeasterly 95.45 feel along the arc of said surve through a central angle of 7°29'29" to the point of reverse curvature of a 15 foot radius curve concave to the Southwest; thence Southwesterly 23.91 feet along the arc of said curve through a central angle of 91°1954" to a point of langency, thence South 46°32'38" East 20 79 feet along a radial the thence North 13°27'22" East 2.05 legt; Thence South 46"32'38" East 2351 legt to a point of curvature of a 15.00 foot radius curve concave to the Southeast; thence Northeasterly 21.74 feet along the arc of said curve through a central angle of 33.03.20" to a point of reverse curvature of a 730,00 foot radius curve concave to the Northeast. thence Southeasterly 53.68 feel along the arc of said curve through a central angle of 4°12'47" to a point from which the radius point bears North 36°16'59" East; thence leaving said Right-of-Hay Line and running South 36°16'59" riest 101.85 feel; thence South 52°59'09" Hest 23021 feet; thence North 29°18'49" Hest 6.94 feet; thence South 73*44'42" West 265.97 feet; thence South 28*26'08" East 62.27 lest; thence South 45°47'45" west 353.47 feet to the Point of Beginning.

Contains 8.94 acre

ANCIAL COR

icial.

20090030375 08/05/2009 10:20:07 AM Page 20 of 35 Washington County

PARCEL 30 Canyon View Ridge at Sunbrook

LEGAL DESCRIPTION:

Color

Beginning at a point South 00° 09' 37 East. 951.77 feet along the West Section Line and North 90°00'00' East. 1347.34 feet from the true Northwest Corner of Section 27. Township 42 South, Range 16 West, 5alt Lake Base & Meridian, said point being the Northeast Corner of a 60.00 foot wide Public Street. Emeraud Drive, dedicated for public use by a "Declaration of Dedication" in favor of 5t. George City, Recorded , 199 at Entry No. Book Page : replacing an earlier recording at Entry No. 398842, Book 639, Page 530 and running thence along said public street in the following two (2) courses; South 36°1107 West, 1.75 feet; South 39°38'77 West, 75.99 feet; thence South 79°03'47 West, North 02 5'45 West, 500.62 feet; thence North 00°14'50 East 83.08 feet; thence South 89°40'00 West, 479.14 feet; thence South 63°32'57" West, 602.57 feet; thence South 27°01'51" West, 172.29 feet; thence South 66°19'28' West, 312.17 feet; thence North 84°32'50" West, 94.58 feet; thence North 05°27'10" East, 110.00 feet to a point on a 175.00 foot radius curve, the radius point of which bears North 05°27'10" East; thence Northwesterly 51.58 feet along the arc of said curve, concave to the Northeast through a central angle of 18°53'12"; thence North 22°20'22" East, 159 87 feet to a point on the Supercek Cott Course Boundary, thence 169.87 feet to a point on the Sunbrook Golf Course Boundary: thence along said Golf Course Boundary as follows South 54°46'25" East. 13.36 feet: Thence North 66°19'28" East, 129.20 feet: thence North 27 01 51" East. 188.00 feet; thence North 63 32'57" East 406.27 feet; thence North 49°10'38 East, 179.24 feet; thence North 72°38'46" East, 167.44 feet; thence North 89°40'00" East, 525.32 feet: thence North 42°07'30" East, 89.53 feet; thence North 00°00'00" East, 8.82 feet; thence North 67°55'22" East, 55.35 feet; thence North 90°00'00" East, 197.7% feet; thence South 05°02'59" East, 380.29 feet; thence South 02°15'46" East, 442.70 feet; thence departing said Golf Course Boundary South 87°44'14" West, 113.39 feet; thence South 02.15'46" East, 202.51 feet to the point of curvature of a 330.89 foot radius curve; thence Southeasterly 5009 feet along the arc of said curve, concave to the Northeast through a central angle of 08 +0'27 (to the point of Beginning)

Containing 17.781 acres.

C^Ó

ALCO CO

20090030375 08/05/2009 10:20:07 AM Washington County Page 21 of 35

MOGHICICII CORN

NOFFICIAL CORN

jal Color

Official Color

UNOM

COR

PARCEL 31 Canyon View Ridge at Sunbrook - Phase 2

DESCRIPTION: LEGAL

Parcel No. 1

official.

NOFFICIAL.CORN

MOHICIEI COPY

Mothicial Color

MOATICITE CORN

Filcital Color

Beginning at a point South 00°09'37' East, 1025 BI feet along the West Section Line and North 90°00'00' East, 1009.06 feet from the True Northwest Corner of Section 27, Township 42 South. Range 16 West of the Salt Lake Base and Heridian and running thence North 79°03'47' East, 90.17 feet to a point on the right of way of Emeraud Drive, a 60 foot wide public street; thence South 10°55'13' Edst, 62.16 feet to the point of curvature of a 373.00 foot radius curve; thence Southwestern 133.94 feet along the arc of said eurore concave to the West through a central angle of 20°34'25': thence South 09°38'12' West. 51 feet to the point of curvature of a 25.00 foot radius curve; thence Southwestern 37.75 feet along the arc of said curve concave to the North right of way line of a 80.00 foot wide public street; thence North a3'4'90'' west 78.88 feet along the said North right of way line; thence North 05'09'10' East, 102.45 feet; thence North 03'50'' west, 12.73 feet To the Roint of Beginning.

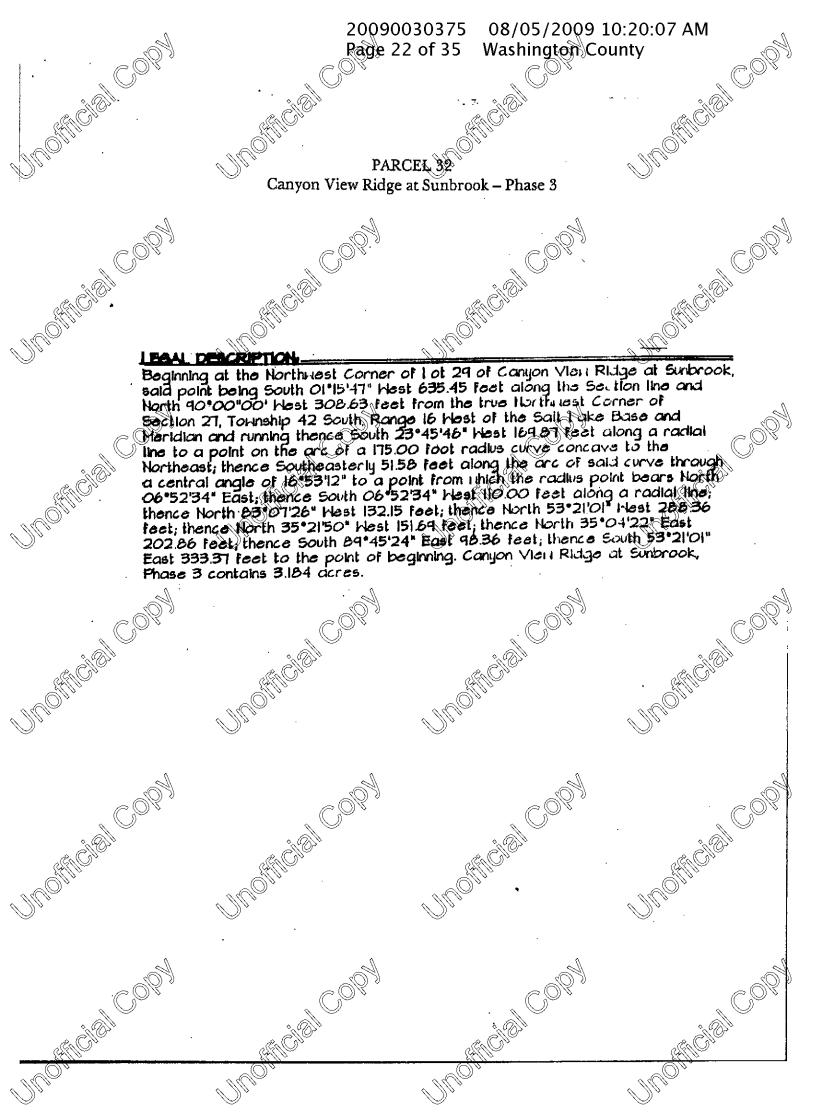
Parcel No. 1 Contains 0.470 Acres

All Cital Color

JA

Mofficial Color Parcel No. 2 Beginning at a point South 00°09'37" Cast, 951.77 feet along the West Section Line and North 90°00'00" Cast, 1847.346 feet from the True Northwest Corner of Section 27, Township 42 South. Range 18 West of the Salt Lake take and Heridian, said point being on the East right of way line of Ernaraud Drive a 60.00 foot value wake street at the point of curvature of a 330.89 foot radius curve; the Northeast through a central angle of 00°10'27, thened North 02°15'16" West, 102.51 feet along said East right of way line of Erneraud Drive; thence leaving said East right of way line of Erneraud Drive; thence leaving said East right of way line of Erneraud Drive; thence leaving said East right of way line of Erneraud Drive; thence leaving said East right of way line of Erneraud Drive; thence leaving said East right of var line North 87°4*118" East, 113.59 feet; thence South 02°15'16" East, 15.30 feet; thence South 10°33'14" East, 406.76 feet; thence South 86'500 foot radius curve, the radius point of which bears South 25°11'37" West; thence Northwesterif 102.19 feet along the arc of said curve concave to the Southwest through a central angle of 10°16'29" to the point of reverse curvature of a 25.00 foot radius curve, the radius point of which bears North 14°55'00" East; thence Northeast through a central angle of 04'13'04' to the East right of way of Erneraud Drive; hence along said right of way line in the following three (3) courses; North 09°38'12" East, 5.83 feet to the point of curvature of a 433.00 foot radius curve; thence Northerty 155.48 feet along the arc of said curve concave to the point of way of Erneraud Drive; hence of said curve concave to the west through a central angle of 20°34'25"; thence Northerty 155.48 feet along the arc of said curve concave to the west through a central angle of 20°34'25"; thence North in 56'13" West. 111.64 feet to the point of Point of Beginning Parcet No. 2 Confains 1.415 acres. Parcel No. 2 10 Parcel No. 2 Contains 1.413 acres.

ANCIAL CORN





20090030375

Rage 23 of 35

08/05/2009 10:20:07 AM

Washington County

Beginning at a point North 89"24'02" East, 1102.52 . et and North 00"00"00" East 21.44 feet from the True Northwest Corner of Section 27, Township 42 South, Range 16 West of the Salt Lake Base and Meridian said point being a point on the Boundary Line of Sunbrook Golf Course; thence along said sambrook Golf Course Boundary Line in the following ten(10) courses: South 90°00'00' West 91.34 feet thence South 19°59'29" West, 10.64 feet; thence South 90°00'00 West, 60.05 feet; thence with 02°15'46' West, 10.00 feet; thence South 90.00'00' West, 94.58 feet; thence North 00.00.00" East. 110.00 feet; thence North 11.21.28" West. 75.06 of which bedise North 31.31:35" East; thener Northwesterly 53.68 fret & along the arc of said curve concave to the Northeast through a central angle of 01 02'17" to the point of reverse curvature of a 15.00 for radius curve, the addius point of which bears south 39'01'22" West; then e Westerly 21.74 feet along the arc of said curve concave to the South through a central angle of 03°03'20"; thence North 17°58'0." West, 23.51 feet; thence South 12.01'50" West, 2.05 feet; thence North 7.50'02" West, 26.79 feet to live print of compound envalure of a 15.00 foot radius curve. the addius wint of which bear North 13.25.26" West: thence Northwestern 23.91 feet along the arc of said curve concave to the West through a central angle of 91°19'5t" to the point of reverse curvature of a 73000 foot radius curve concave to the Northeast, the radius point of which bears Nort, 45°14'10" west: thence Northwesterly 182.86 feet along the arc of said curve through a central angle of 14°21'07' to a point on the boundary of Sunbrook Golf Course; thence doop the said wolf Course Boundary of Sunbrook Golf Course; thence along the said foll Course Bounda. In the following fifteen (15) courses; North 30°24'12" West, 1460 feet: "Lence North 59°32'48" Last, North 30°24'12" West, 1460 feet: 'Lence North 59°30'48" East, 60.00 feet; then South 30°24'12" East, 10.00 feet; thence North 59°35'48" East, 95.18 feet; thence South 30°24'12" East, 70.00 feet; Hence South 72°04'06" East, 190.25 feet; thence South 09°22'20" Fast, 104.39 feet; thence South 70°29'21" East, 134.74 feet, thence South 49°44'42" East, 179.51 feet; thence South 87°58'55" i'ast, 100.37 feet; thence North 62°36'17" East, 14.00 feet; thence 50'55" i'ast, 100'3" Eau, 144.87 feet; thence 5 with 60°43'55" East, 100'2 feet; thence South 22°22'06" West 403.82 feet; thence South 82°45'55" West, 72.00 feet; to the point of beginning.

"THE FRENCH QUARTER" AT SUHBROOK "Infains: 10.218 Acres.

Mofficial Color 20090030375 08/05/2009 10:20:07 AM Rage 24 of 35 Washington County

PARCEL 34 Santa Maria Subdivision at Sunbrook, Phase 1

LEGAL DESCRIP

MCIAL CORN

Unofflicitel Coley

Mofficial COP

MOGHICION CORN

NOFFICIAL CORN

UNO HICIAL COPY

JANO MU

LECAL DESCRIPTION: In the color UNO HIGION COR COR

NOF THEIRING

ital Color

Mofficial Copy 20090030375 08/05/2009 10:20:07 AM Page 25 of 35 Washington County

UNOFFICIENCORY

UNO HIGIDI COR

PARCEL Santa Maria Subdivision at Sunbrook, Phase 2

<u>LEGAL</u>

NOFFICIAL CORN

UNOTICIEN CORN

NOFFICIEN-CORN

MOHICION

MOHICIEN COPY

NOTHERDI.

UNOTHCIEN CORN

, Cole

SANTA MARIA AT SUNBROOK. PHASE 2 EXPLANATION, Boundary description incorporates the St. George City Horizonta Control Network bearing rotation. Rotation from record bearings to HCN bearings is Q1"25'23" clockwise.

Beginning at a point South 01°15'47" West 1438.26 feet along the Section line and North 90°00'00' West 68.06 feet from the true Northwest Corner of Section 27, Township 42 South, Range 16 West of the Salt Lake Base and Meridian and running thence North 22'1735 West 274,979 feet along a radia line to a point on the arc of a 600.00 bot radius curve concave to the Southeast, said point being the center line of subroak Drive, on 80.00 foot file public street; thence Northeasterly 15680 feet along the arc of said curve through a central angle of 14*58'25" to the point of tangency; thence North \$2,40'50" East 403,448 feet to the point of curvature of a 800.00 foot radius curve concave to the Southeast; thence Northeasterly 37.16 feet along the arc of sold curve through a central angle of 02.3940" to a Point from which the radius point bears South 04.3930" East, sold point being on the West boundary line of Santa Maria Subdivision at Sunbook Phase I, thence along a radial line South 04*34'30" East 40.00 feet to a point of curvature of a 15.00 foot radius curve concave to the Southwest from which the radius point bears South 04"39"30" East; thence Southeasterly 24.49 feet along the arc of said curve through a central angle of 93°3150° to the point of Tangency; thence North 88°52'20° East 60.00 feet to a point of curvature of a non tangent 15.00 foot radius curve concave to the Southeast, from which the radius point bears North 88°26'12 East, thence Northeasterly 24.57, there along the arc of said curve through a central angle of 93°49'48" to a point on the South Right-of-Way line of said Sunprook Drive, said point being a point of compound curvature of a 760.00 foot radius curve concave to the Southwest from which the radius point bears South 02% 03" West; thence Southeasterly 345 75 feet along the arc of said curve through a central angle of 26°03'57" to the point of reverse curvature of a 1040.00 tool radius curve concave to the Northeast, from which the radius point bears North 28°20'00" East; thence Southeastorily 183.18 feet along the arc of said curve through a central angle of 10°053)" to a point from which the radius bears North 18°14'29" East; thence leaving said Right-of-Way line of Sunbrook Drive South 18°14'29" East; thence south 86°36'23" West 548.504 feet to the 79°26'47" West 471.272 feet; thence South 86°36'23" West 548.504 feet to the Beart of Bearloss Conta Maria at Sunbrook Phase 2 contains 7217 acres Point of Beginning. Santa Maria at Sunbrook Phase 2 contains 7.217 acres.

NOFFICIEN CORN

UNOMICIAI COPY

20090030375 08/05/20 Page 26 of 35 Washingto

08/05/2009 10:20:07 AM Washington County

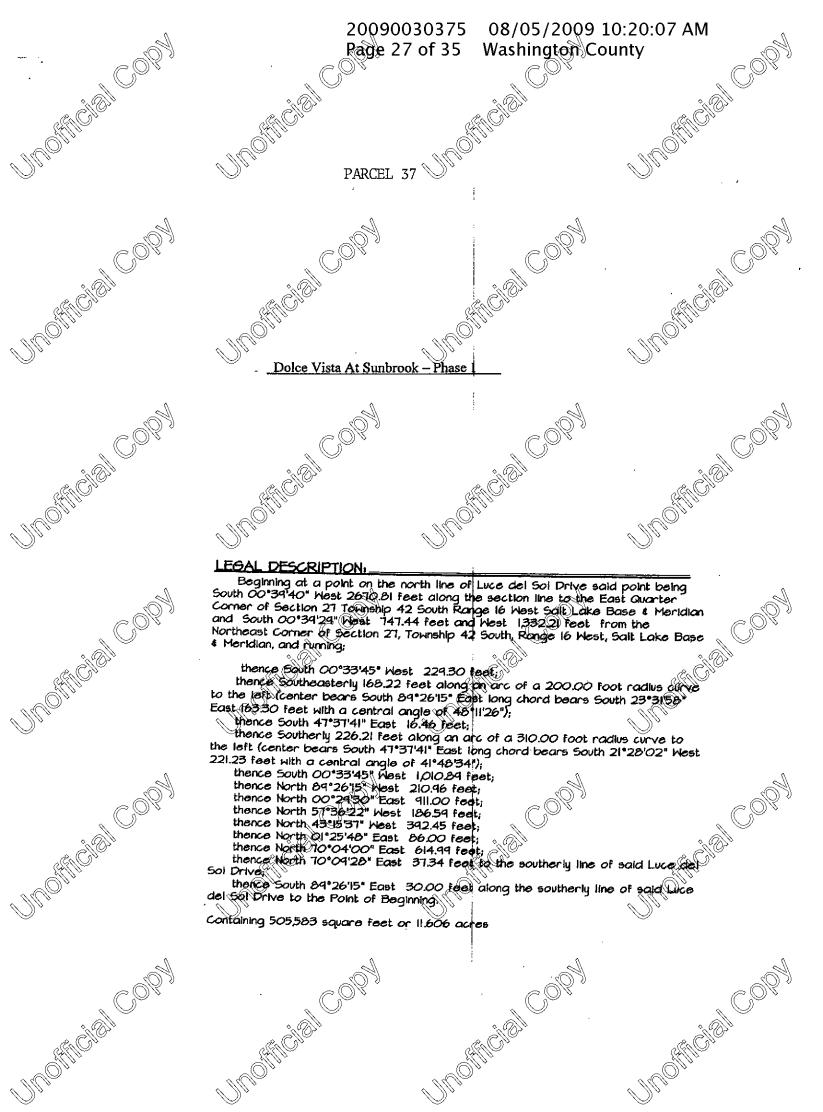
PARCEL 36 Crescent Pointe Townhomes at Sunbrook

ICIEN COR

OFFICIAL

ANCON

Beginning at a point on the northerly right of way line of Sunbrook Drive, an 80.00 Poot wide public street recorded January 31, 1990 as Entry Number 35999, official records of Washington County, Utah, said point lies North 00"39140" East 274.59 feet along the section line and North 90'00'00" West 2028.35 feet from the east quarter corner of Section 27, Township 42 South, Range 16 West of the Salt Lake Base and Meridian and is on the arc of a 612.10 foot radius curve concave northerly, the radius point of which bears North 17º11'26" West, and running thence coincident with said right-of way line in the following these (3) courses. westerly 563.00 feet along the arc of said curve through a central angle of 52°41'58" to the point of compound curvature of a 524.02 foot radius curve concave northeasterly; thence northwesterly 344.30 feet along the are of said curve through a central angle of 37.38'44" to the point of tangency; thence North 16.50'44" West 83,03 feet, thence leaving said right-of-way line South 86"30"31" East 103.57 leet; thence South 65" 3146" East 19.82 feet to a point on the center section line of said section, said point lies South 00°2831" West 2,008.04 Feet from the north quarter corner of said section; thence along said center section line South 00.28'31" West 102.66 feet; thence leaving sold center section line South 83"34'37" East 307.13 feet (307.00' deed), thence South \$2"28'01" East 132.35 lest; thence South 62"00'23" East 259.38 feet; thence South Ol*25'43" West 87.04 feet to a point on sold right-of-way line and the point of beginning. Contains 3.647 acros.



20090030375 Page 28 of 35

08/05/2009 10:20:07 AM NOFFICIEN COR Washington County

UNOFFICIAL

PARCEL 38

NOT COR

UNOFFICIAL CORN

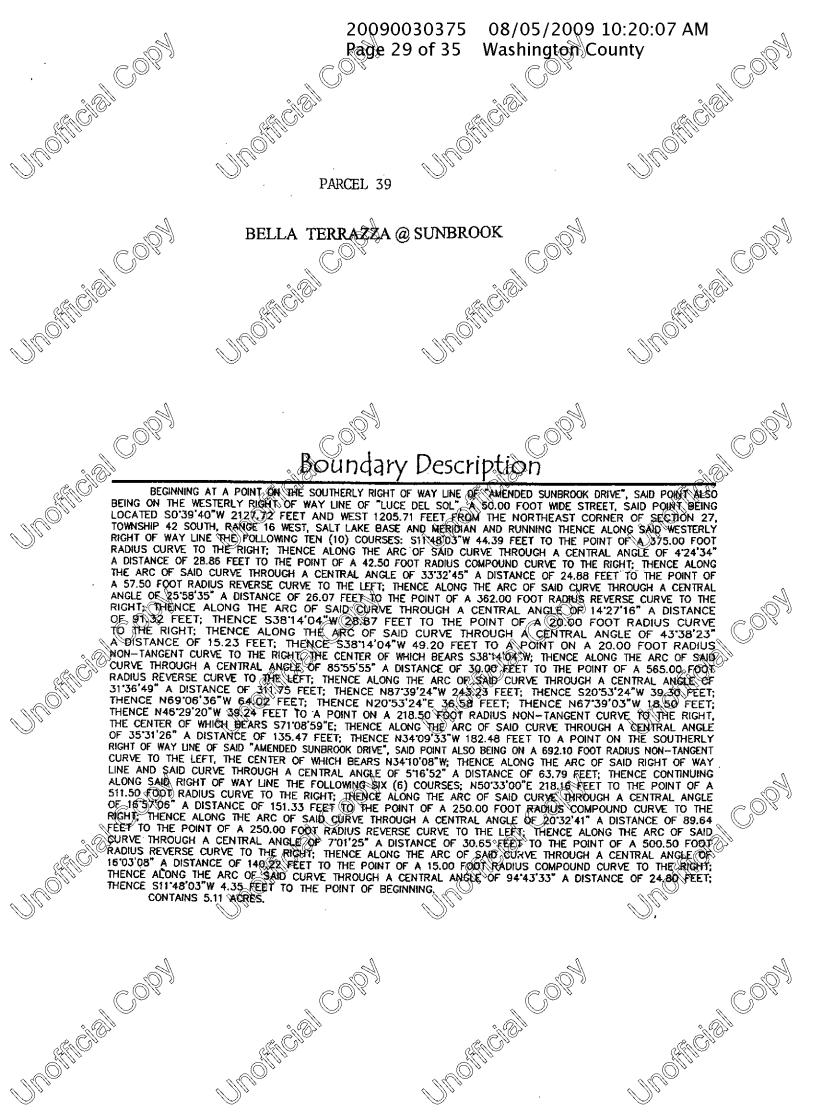
A MARIA AT SUNBROOK PHASE 4

BOUNDARY DESCRIPTION

MORTICION COLPY BEGINNING AT A POINT N89'10'35" W 804.89 FEET ALONG THE SECTION LINE, AND EXTENSION, AND SOUTH 603.48 FEET FROM THE TRUE NORTHEAST CORNER OF SECTION 28, T42S, R16W, SLB&M, SAID POINT BEING THE MOST WESTERLY CORNER OF LOT 65, "CANYON VIEW RIDGE AT SUNBROOK, PHASE 3" AS RECORDED IN THE OFFICE OF THE WASHINGTON COUNTY RECORDER, RUNNING THENCE ALONG THE SOUTHERLY BOUNDARY OF SAID CANYON VIEW RIDGE THE FOLLOWING THREE COURSES: S35'21'50"E 151.69 FEET THENCE S53'21'01"E 288.36 FEET; THENCE S83'07'26"E 132 S FEET TO THE SOUTHWESTERLY CORNER OF LOT 30, "CANYON VIEW RIDGE AT SUNBROOK" AS RECORDED IN THE OFFICE OF THE WASHINGTON COUNTY RECORDER; THENCE S'83'07'26"E 51.68 FEET ALONG THE SOUTHERLY BOUNDARY OF SAID LOT 30 TO THE NORTHWESTERLY CORNER OF LOT 19, "SANTA MARIA AT SUNBROOK, PHASE 3" AS RECORDED IN THE OFFICE OF THE WASHINGTON COUNTY RECORDER; THENCE ALONG THE WESTERLY BOUNDARY OF SAID "SANTA MARIA AT SUNBROOK" THE FOLLOWING TWO COURSES: S6'52'40" 25.00 FEET; THENCE S22" 30"E 64.04 FEET TO THE NORTHWESTERLY CORNER OF LOT 18 OF SAID "SANTA MARIA AT SUNBROOK, PHASE 3"; THENCE S67'44'58"W 10.00 FEET; THENCE S22'17'30"E 76.67 FEET; THENCE N67'44'58"E 10.00 FEET TO THE SOUTHWESTERLY CORNER OF SAID LOT 18; THENCE ALONG THE WESTERLY BOUNDARY OF SAID "SANTA MARIA AT SUNBROOK, PHASE, 3" THE FOLLOWING COURSE, S2217'30"E 168.38 FEET TO THE SOUTHERLY LINE OF SUNBROOK DRIVE, SAID POINT BEING ON A 560.00 FOOT RADIUS CURVE TO THE LEFT, THE RADIUS POINT OF WHICH BEARS S22'17'30"E; THENCE SOUTHWESTERLY 261.54 (EDT ALONG THE ARC OF SAID CURVE; THENCE S40'58'52"W 147.10 FEET TO A POINT ON A 740.00 FOOT RADIUS NON-TANGENT CURVE TO THE LEFT THE RADIUS POINT OF WHICH BEARS S42'56'44" W; THENCE NORTHWESTER 90.15 FEET ALONG THE ARC OF SAID CURVE; THENCE N54'02'04"W 56.91 FET TO THE POINT OF CURVATORE OF A 750.00 FOOT RADIUS CURVE TO THE LEFT, THE RADIUS POINT OF WHICH BEARS S35'57'56"W; THENCE NORTHWESTEREY 342.54 FEET ALONG THE ARC OF SAID CURVE; THENCE N9 52 28"E 165.96 FEET TO A POINT ON A 915.00 FOOT RADIUS CURVE TO THE LEFT, THE RADIUS POINT OF WHICH BEARS \$9'52'28"W; THENCE NORTHWESTERLY 16.30 FEET ALONG THE ARC OF SAID CURVE; THENCE N8'51'20"E 50.00 FEET; THENCE N7'50'58"E 145.07 FEET; NOTHING COR THENCE N65'48'36"W 75.43 FEET; THENCE N30'19'22"E 166.86 FEET, THENCE N59'40'38"W 123.73 FEET; THENCE N1'33'17"E 149.31 FEET; THENCE S65'01'38"E 184.15 FEET TO THE POING OF BEGINNING. CONTAINING 8.788 ACRES.

UNOFFICIAL

UNOFFICIAL



MOGHICION CORN MOGHICION CORN 20090030375 08/05/2009 10:20:07 AM Rage 30 of 35 Washington County 7 (Q) ' PARCEL 40 Mofficial Color AT SUNBROOK PHASE 2 MOGHICION CORN THE POINTE MOGACION COPY MOGHICION CORN MOMICIAI COPY LEGAL DESCRIPTION: Beginning at a point being North 69,1018" West 2,240.95 feet and 10,000 879.01 feet from the South Quarter Corner of Section 22, Township 42 South, Range 16 West, Salt Lake Base & Meridian, and running; thence South 85°43'48" Nest 35.02 feet; thence North 04°612" West 60.00 feet; thence North 34 06°18" West 3.00 feet; thence westering 11257 feet along an arc of a 280,00 foot radius curve to the right (center bears North 03"32'41" East long chord bears North 75.0832. West 109.86 feet with a central angle of 22.3735"); thence North 21°45'22" West 157.41 feet; MOSTICIEN CORN thence North 77*28'33" West 145.98 feet; thence North 46"04'30" West 192.16 leet; thence North 02*10'32* East 54,71 Test; thence South $\partial 1^{\circ}44'28"$ East 54 3 feet; thence North $OO^{\circ}24'01"$ East 60557 feet; thence South $\partial 9^{\circ}35'59"$ East 90.51 feet; , Officia thence South 73°12'10" East 93.65 feet; thence South 49°1055° Fast 236.90 feet; thence North 80°00 6" East 64.08 feet; thence South 13°40'06" East 90.65 feet to the northerly line of the Pointe at Sunbrook Phase I, and running Southwesterly and Southeasterly the following (13) courses along the North and West Boundary line of said the Pointe at Sunbrook Phase 1: thence southwesterly 30.69 feet along an arc of a 20.00 foot radius curve to the right (center bears South 76°19'54" West long chord bears NNOFFICIEN CORN South 20°17'41" West 27.77 feet with a central angle of 87*55'34"); thence southwesterly 64.58 feet along an arc of a 225.00 foot radius curve to the left (center bears South 15.44'32" East long chord bears 500th 66*02'09" West 64.35 feet with a central angle of 16*26'38"); thence South 57*48'50" West 42.99 feet; thence southwesterly 10,25 feet along an arc of a 175.00 fast radius curve to the left (center bears South 32"11"10" East long chord bears South 56°08'08" West 10.25 (Real with a central angle of 03"2124(1) thence South 35 32 34" East 50.00 feet; thence South 32 10" East 138.42 feet; thence South 41 40'57" East 172.34 feet; thence South 23*38'05" East 211.64 feet; thence South 00°59'll" East 98.33 feet; thence South 16°52'48" East 60.00 feet; UNOMICIAI COPY thence South 10*43'46" East 95.41 feet; thence South 57*28'52" East 34.32 feet; thence South 84"17'09" East 178,00 feet leaving sold Phase I Boundary me and running; thence South 69°37'34" West 106.60 feet; thence South 74°04'12" West 258.82 feet; UNOFICIÓ thence North 14*50'30" Post 181.46 foot to the Point of Beginning. taining 475,842 square feet or 10.924 acres. Containing 475,842 square teet or 10.924 acres

20090030375 08/05/2009 10:20:07 AM Page 31 of 35 Washington County

BELLA VISTA AT SUNBROOK

LEGAL DESCRIPTION

NO HIGIDI COR Beginning at a point being South 00°39'29 Nest 103.22 feet along the section line and west 1,129.58 feet from the East Quarter Corner of Section 27, Township 42 South, Range 16 West, Salt Lake Base & Meridian, and running, thence South 48°40'58" West 210.96 Feet;

thence South 56°34'53" West 58.32 feet;

PARCEL 41

thence North 27°45'48" West 57.45 Feet; thence North 87°46'29" West 17.97 Feet to the East line of Luce Del Dol Drive;

thence Northwesterly the fallowing (11) courses along the East line of said Luce Del Sol Drive;

thence northerly 12,000 feet along an arc of a 3,5500 foot radius curve to the left (center begins North 87°46'29" West long chord bears North 03°57'12" West 72.12 Feet with a central angle of 12°21'32"

thence northerly 21.77 feet along an arc of a 515.00 foot radius curve to the right (center bears North 79°51'59" East long chord bears North 08°55(2)" West 21.77 feet with a central angle of 02°25'20");

thence northeasterly 32.56 feet along an arc of a 20.00 foot radius curve to the right (center bears North 82°17'19" East long chord bears North 38°55'40" East 29.08 feet with a central angle of 93°16'42");

Whence easterly 25.22 Jeen along an arc of a 280,00 (post radius curve to the left (center bears North 04°25'59" West long chord bears North 82°59'13" East 25.21 feet with a contral angle of $05^{\circ}09'36"$);

thence North 09°25'95" West 60.00 feet;

thence westering 19.95 feet along an arc of 220.00 foot radius curve to the right (center bears) North 09°35'35" West long Othord bears South 82°21'15 West 14.95 feet with a central angle of 03°53'41

thence noethwesterly 34.77 feet along an arc of a 20.00 foot radius curve to the right (center bears North 05°41'54" West long chord bears North 45°53'57" West 30.55 feet with a central angle of 99°35'55");

thence northerly 308.61 feet along an arc of a 515.00 fact radius curve to the Tight (center bears South 2003559" East long chord be@s North 21°04'02" East 304.01 feet with a central angle of 34"20'02");

thence North 38°14'Q4 East 70.37 feet;

thence northeasterin 196.08 feet along an arc of a 425.00 foot radius curve to the left (center bears North 51°45'56" West long shord bears North 25°01'0 (*) East 194.34 feet with a central angle of 26°26 (QK);

thence North 19747 52° East 48.78 feet to and along the southerly line of Sunbrook Drive Ammended;

thence southerly the following (4) courses along the southerly line of Sunbrook Drive Ammended;

thence northeasterly 41.84 feet along an arc of a 25.00 feet radius curve to the Night (center bears South 78°11/57" East long chord bears North 59°45'01" East 373 Jeet with a central angle of \$5°53'56");

thence easterly 15.43 feet along an arc of a 511.50 feet radius curve to the right (center bears South 1741/59" West long chord bear's South 71°26'09" East 15.43 feet with a central angle of Ol°43'44");

thence South 70°8417" East 99.45 feet;

thence eastering 244.57 feet along an arc of a 925.00 feet radius curve to the left (center dears North 19°25'42" East long chord bears South 78°08 47" East 243.86 feet with a central angle of 15 08 57");

thence South 04°16'02" West 112.27 feet;

thence South 33°47'28" West 83.40 feet;

thence South 31°33'03" West 34.47 feet;

whence South 29°54'17" West \$51.98 feet;

)thence South 47°45'19" West 0101.65 feet;

thence South 49°39'20 West 113.94 feet to the Pant of Beginning.

ANCIA COR

Containing 272,033 square feet or 6.245 acres

