Amended Restrictive Covenants Page 1 of 33 Russell Shirts Washington County Recorder 05/03/2019 02:05:55 PM Fee \$0.00 By STATE OF UTAH SCHOOL AND INSTITUTIONAL TRUST LANDS ADMINISTRATION

# SIXTH AMENDMENT TO AND RESTATEMENT OF THE DECLARATION OF COVENANTS, CONDITIONS AND RESTRICTIONS OF FORT PIERCE INDUSTRIAL PARK PHASES II, III & IV

THIS AMENDMENT TO AND RESTATEMENT OF THE DECLARATION OF COVENANTS. CONDITIONS, AND RESTRICTIONS OF FORT PIERCE INDUSTRIAL PARK PHASES II II & IV is made as of the day of May 2019, by Declarant, State of tah, acting through the School and Institutional Trust Lands Administration, with regard to all that real property located in Washington County, Utah, described in Exhibit A, attached hereto and made a part hereof. This Amendment is made pursuant to Section 7.5 of the Fourth Amendment to and Restatement of the Declaration of Covenants, Conditions and Restrictions of Fort Pierce Industrial Park Phases II, III & IV, recorded on May 2, 2006, as DOC # 20060017587, and amends and restates, in their entirety, the following documents of record in Washington County:

- (a) THE DECLARATION OF COVENANTS CONDITIONS AND RESTRICTIONS OF Fort Pierce Industrial Park Phases II, III & IV, recorded May 11, 1999, as Entry No. 646930, in Book 1333, at Pages 1234-1244;
- (b) THE DECLARATION OF ANNEXATION OF ADDITIONAL PROPERTY FOR FORT PIERCE INDUSTRIAL PARK PHASES II, III & IV, recorded December 28, 1999, as Entry No. 671704, in Book 1355, at Pages 2295-2296;
- (c) THE AMENDMENT TO DECLARATION OF COVENANTS CONDITIONS AND RESTRICTIONS OF FORT PIERCE INDUSTRIAL PARK PHASES II, III & IV, recoined on April 5, 2002, as Entry No. 760033, in Book 1459, at Pages 2588-2593;
- (d) The SECOND AMENDMENT TO DECLARATION OF COVENANTS CONDITIONS AND RESTRICTIONS OF FORT PIERCE INDUSTRIAL PARK PHASES II, III & IV, recorded on June 3, 2002, as Entry No. 767360, in Book 1468, at Pages 1358-1370;
- The THIRD AMENDMENT TO AND RESTATEMENT OF THE DECLARATION OF COVENANTS CONDITIONS AND RESTRICTIONS OF FORT PIERCE INDUSTRIAL PARK PHASES II, III & IV, recorded on June 10, 2005, as Entry No. 950528, in Book 1753, at Pages 1497-1518
- (f) The FOURTH AMENDMENT TO AND RESTATEMENT OF THE DECLARATION OF COVENANTS, CONDITIONS AND RESTRICTIONS OF FORT PIERCE INDUSTRIAL PARK PHASES II, III & IV, recorded on May 2, 2006, as DOC # 20060017587;

STG\_835728.2

- The DECLARATION OF ANNEXATION FOR FORT PIERCE INDUSTRIAL PARK PHASES II, MI & IV, recorded June 15, 2010, as DOC ID 20100019528; and
- FIFTH AMENDMENT TO AND RESTATEMENT DECLARATION OF COVENANTS, CONDITIONS AND RESTRICTIONS OF FORT PIERCE INDUSTRIAL PARK PHASES II, IIL V, recorded on May 19th, 2015 as DOC # 20150016847;

which affect that property described in Exhibit A attached hereto (the "Property").

To establish a general plan for the improvement and development of the Property; to ensure adherence thereto so as avoid improper development and use of the Property; and provide adequately for consistent quality of improvement and use, Declarant desires to subject the Property (for the benefit of all Lots within the Property), to these terms, covenants, conditions, and restrictions. Declarant intends for the Property to be held, improved, and conveyed subject to these terms, covenants, conditions, and restrictions.

NOW, THEREFORE, Declarant hereby declares that the Property is now held, and shall be transferred, sold, leased, conveyed and occupied subject to the terms of this Declaration and all covenants, conditions, and restrictions herein set forth, each and all of which is and are for and shall inure to the benefit of and pass with each and every Lot of the Property and apply to and bind the heirs, assigns, and successors in interest of each and every Owner any Lot or portion of the

#### ARTICLE 1 **DEFINITIONS AND CONCEPTS**

The following definitions and concepts control in this Declaration:

- "Additional Property" means and refers to any real property which is subsequently annexed to the Property as described in Section 9.2.
- 1.2. "Articles" means the Articles of Incorporation of Fort Pierce Industrial Park Phases II, III & IV Owners Association.
- "Association" Association means the Fort Pierce Industrial Park Phases II, III & IV Owners Association.
- "Bylaws" means and refers to the Bylaws of the Fort-Pierce Industrial Park Phases II, III & IV Owners Association
- 1.5. "Common Property" means all real property (including any improvements thereto and facilities thereon lowned or hereafter acquired by the Association for the common use and enjoyment of the Owners. Common Property includes that portion of Property owned by the Association shown or designated on a Plat as Common Property. Common Property is dedicated

to the common use and enjoyment of the Owners, and is not dedicated for the use of the general public, except as specifically determined by the Directors. Specifically exempted from Common Property are Lots and dedicated public streets, if any, that are identified a Plat. Common Property shall also include all land in which the Association has an easement right.

- "Common Expense" means the actual and estimated expenses incurred, or anticipated to be incurred, by the Association for the general benefit of the Owners, including any reasonable reserve, as the Board may find necessary and appropriate under the Governing Documents. Common Expenses does not include any expenses incurred by the Declarant during the Development Phase for initial development or other original construction costs unless approved by a majority vote of the Members.
- 1.7. "Declarant" means the State of Utah, acting through the School and Institutional Trust Lands Administration, its heirs, successors, and assigns. All powers and authority reserved by, or given to, Declarant under this Declaration may be exercised on behalf of Declarant by Fort Pierce Business Park, L.C., which shall be agent for Declarant in the exercise of these powers and authority.
- 1.8. "Declaration" means this instrument and any amendments, restatements, supplements, or annexations thereto, which are recorded in the office of the Washington County Recorder.
- 1.9. "Development Phase" shall be the time from the date of this Declaration until Declarant transfers legal title to more than ninety percent (90%) of the total acreage to bona fide purchasers.
- 1.10. "Directors," "Board of Directors," or "Board" means the governing body of the Association.
- 1.11. "Governing Documents" means, collectively, this Declaration, the Articles, the Bylaws, and any amendments or supplements to these documents, and includes any rules and regulations established under the Declaration, Articles, or Bylaws, and any resolutions adopted by the Board, as the same may be amended from time to time.
- 1.12. "Lot" means a separately numbered and individually described plot of land shown on a Plat designated as a Lot for private ownership, but specifically excludes the Common Property. Until such time as a subdivision plat is recorded, the term "Lot" shall mean and refer to any parcel of property within the Property owned by someone other than Declarant. The State of Utah has not recorded a "Plat" for the Fort Pierce Industrial Area at this time. Rather, the Property has been and is being sold on a "metes and bounds" description basis. At the time of recordation of a "Plat" if such is required, as outlined in Section 2.4, all parcels will receive a number designation as suggested in the Description of the individual parcels.

STG\_835728.2

- 1.13 "Lot No. 20" means that Lot described on Exhibit B, attached hereto and made a part hereof.
  - "Lot Owner" means and is synonymous with the term "Owner". 1.14.
- "Member" means and "synonymous with the terms "Owner" and "Lot Owner" and is used in this Declaration and in the other Governing Documents to identify the Lot Owners as members of the Association
- "Mortgage" includes "deed of trust" and "mortgagee" includes "trust deed beneficiary."
- "Owner" means the entity, person, or group of persons or entities owning fee simple title to any Lot or parcel of real property in the Property. The term "Owner" includes contract purchasers but does not include persons who hold an interest merely as security for the performance of an obligation unless and until title is acquired by foreclosure or similar proceedings.
- "Plat" means a subdivision plat, survey, or plan that describes the Property and has been recorded with the Washington County Recorder or any replacements thereof, or alterations. amendments, or additions thereto. Declarant may prepare and record one or more plats designating ownership of the various Lots of the Property. Upon request, each Owner shall give written consent to the preparation and recording of said plat(s).
- "Property" means that certain real property described on Exhibit A hereto, and such annexations and additions thereto as may hereafter be subjected to this Declaration.
- "Rules" or "Regulations" means and refers to any rules or regulations created by the Board, pursuant to its authority under the Governing Documents, to govern the Association.

#### ARTICLE√2 DECLARATION

Declaration. Declarant hereby declares that the Property is now held, and shall be 2.1. transferred sold, leased, conveyed and occupied subject to the covenants, conditions and restrictions herein set forth, each and all of which shall run with the land and remain in full force and effect and apply to and bind the heirs, grantees, assigns and successors in interest of each and every Owner of a Lot of the Property. Each Owner of any Lot of parcel in the Property covenants and agrees to use the Property only in accordance with the provisions hereof and to refrain from using the Property in any way inconsistent with, or prohibited by, the provisions of this Declaration. It is the intent and purpose of this Declaration to create mutual and equitable servitudes upon the Property in favor of all other Dots located therein, creating reciprocal rights and obligations between the respective Lot Owners, and creating a privity of contract and estate 

STG 835728.2

between the Lot Owners

2.2. <u>Purpose and Intent</u>. It is the intent of this Declaration to allow general industrial manufacturing, warehousing, and marketing activities to be carried out within a building or buildings on the Property, provided that such activities are consistent with applicable zoning and other regulations that govern the Property. It is the further intent and purpose of this Declaration to control the user-occupant density on the Property, to expressly prohibit certain uses of the Property, and to protect the character of the Property.

#### 2.3. Lots.

- (a) Structures may be constructed on Lots as permitted herein, subject to approval of the Board or the Architectural Control Committee as set forth herein, and in accordance with and subject to the ordinances and building regulations of the City of St. George, including the Hillside Ordinance, and other applicable rules and regulations.
- (b) Except as otherwise provided herein, each Owner is responsible for maintenance and upkeep of the Owner's Lot. Each Owner must maintain all structures, landscaping, and improvements on the Owner's Lot in good condition and repair. If any Owner fails to perform this maintenance, the Association may perform such maintenance and assess the cost of said to the subject Lot as a specific assessment. This is in addition to the Association's right to exercise all other rights and remedies contained herein.
- (c) No Lot shall be smaller than one acre in size. However, the Declarant may approve a smaller lot size if Declarant deems it necessary for the development of the Property, including for utility, governmental, or other such purposes or uses.
- 2.4. Consent to Recording Plat; Subdivision into Lots. As set forth in Section 1.12, this Declaration is executed in contemplation of subdivision of the Property into Lots. Therefore, it is contemplated that a subdivision plat describing the Lots and including dedicated streets and required utility and dramage easements may be recorded by the Declarant. Each Owner agrees to provide his consent, as may be necessary to record, after or amend any such Plat.

#### 2.5. Common Property.

- (a) Ownership: Conveyance. By recording a Plat Declarant will convey title to the Common Property shown on the Plat to the Association, subject to this Declaration, and easements and rights-of-way of record. The Association shall accept the conveyance of the Common Property.
- (b) Rights of Use and Rules and Regulations Concerning the Common Property. Every Lot Owner has a right and easement of use and enjoyment in and to the Common Property, which easement is appurtenant to and shall pass with the title to every Lot, subject to the

5

STG 835728.2

Governing Documents. The Board has the right to establish and enforce rules and regulations governing the use of the Common Property, including rights of use, hours of use, and delegation of use. Additional rights to establish rules and regulations governing the Common Property may be set forth and established elsewhere in the Governing Documents.

- (c) Board Rights in Common Property. The Board has the right, for and on behalf of the Association, to: (a) insure, maintain, care for, repair and replace the Common Property; (b) with the approval of at least 75% of Lot Owners, to sell, exchange, hypothecare, alienate, mortgage, encumber dedicate, release or transfer all or part of the Common Property to any private individual, comporate entity, public agency, authority, or utility; (c) grant easements for public utilities or other public purposes not inconsistent with the intended use of the Common Property; (d) take such steps as are reasonably necessary or desirable to protect the Common Property against foreclosure; and (e) take such other actions with respect to the Common Property which are authorized by or otherwise consistent with the Governing Documents.
- Leany damage is caused to the Common Property by any Lot (d) Damage. Owner or the Lot Owner's tenants, agents, guests, employees, contractors, licensees or invitees, the Lot Owner shall, upon demand, reimburse the Association for the cost of repairing the damage; but only if the cost exceeds insurance proceeds, if any, received by the Association.
- Maintenance. The Association must maintain the Common Property at all times in good and clean condition and repair.

#### **ARTICLE 3** MEMBERSHIP AND VOTING RIGHTS

- Membership. Each Lot Owner shall be a Member of the Association. Membership in the Association automatically transfers upon conveyance of title to a Lot by the record Owner thereof to another person or entity.
- Voting Rights. The Association has one class of voting membership. Members are entitled to one vote for each acre of land owned. Fractional votes shall be allocated for fractions of acres owned. No matter how many parties are participating in ownership of any Lot, the group of those parties shall be treated as one Owner. The vote for such Lot shall be exercised as they among themselves determine, but in no event will they be entitled to more votes than the total allocated to that Lot. Membership in the Association is appurtenant to and may not be separated from Lot or parcel ownership.
- 3.3. Change of Corporate Status. The Association has been set up and established as a nonprofit corporation under Utah law. However, the continuing existence and viability of the Association is not vested in its corporate status. During any period in which the Association is not incorporated or otherwise has a change of corporate status (for example, involuntary dissolution under the Utah Nonprofit Corporation Act for failure to file for corporate renewal), the Governing

STG\_835728.2

Documents shall nevertheless continue in effect as the Governing Documents of the Association. and the Association, the Board, and all officers and committees operating under the authority of the Governing Documents shall have all rights, powers, and authority granted therein, and no Lot Owner may escape or avoid any assessment, charge, lien, rule, or other matter contained in the Governing Documents because of any change of corporate of status. In the case of nonincorporation, the Board is authorized to the extent it deems necessary, and without approval of the Members, to reincorporate under a same or similar name and such corporation shall be deemed the successor to the Association. In the event the Board does not reincorporate, the Association shall continue to operate and function under the Governing Documents as an unincorporated association. Upon reincorporation the Board shall readopt Bylaws for the Association that are the same as the Bylaws that were in existence at the time of termination of dissolution.

- 3.4 Validity of Votes and Consents. Any consent or vote given by a Lot Owner on any Association matter requiring a vote is valid for a period of 90 days. For example, if an Owner votes, and subsequently sells his Lot within 90 days of the vote, the vote of the prior Owner is binding on any subsequent Owner who takes title of the Lot during that 90-day period.
- Rulemaking Authority. Subject to the provisions of the Governing Documents and 3.5. Itah law, the Board may adopt, amend, revise, supplement, and repeal rules and regulations governing, among other things: use of any Common Property; parking restrictions and limitations; vehicular travel within the Property; and restrictions on other activities or improvements conducted within the Property which the Board deems out of character and inconsistent with applicable zoning ordinances.
- Notice; Promulgation of Rules. A copy of the Rules and Regulations, as they may from time to time be adopted, amended or repealed, shall be mailed or otherwise delivered to each Lot Owner within 15 days after the date of the Board meeting where the changes were made and may, but need not be, recorded. Upon such mailing or other delivery, said Rules and Regulations. shall have the same force and effect as if they were set forth in and were a part of this Declaration. In addition to or in lieu of providing notice by mail, the Board may provide notice by electronic means such as electronic mail (email) to Lot Owners. Lot Owners shall at all times keep the Board informed as to the Dot Owner's current mailing address and a current email address for such purpose.
- Management Agreement; Property Manager. The Board may engage for the Association the services of a property manager to perform such duties and services as the Board shall authorize. The Board may delegate to and otherwise authorize the property manager to perform those services which the Board itself may perform under the Governing Documents. Any contract or agreement for services entered into by the Board for and on behalf of the Association shall not exceed a term of two years. Fees, costs, and other charges of the property manager shall be Common Expenses

**ARTICLE 4** 

# FINANCES AND OPERATIONS

- Authority to Assess Owners. 4.1. The Association is hereby authorized to levy assessments as provided for in this Article and elsewhere in the Governing Documents.
  - Creation of Lien and Personal Obligation of Assessment Each Owner by accepting a deed or other conveyance of any Lot even if it is not expressed in the deed or other instrument of conveyance—covenants and agrees to pay to the Association assessments or charges as authorized in the Governing Documents including: (1) annual assessments or charges; (2) special assessments for capital improvements, such assessments to be fixed, established, and collected from time to time as hereinafter provided; (3) additional assessments; (4) emergency assessments; (5) any other amount or assessment levied or charged by the Association or Board pursuant to this Declaration; and (6) interest, costs of collection and reasonable attorney fees, as hereinafter provided. All such amounts shall be a charge on the land and shall be a continuing lien upon the property against which each such assessment or amount is charged. Such assessments and other amounts shall be the personal obligation of (a) the person who was the Owner of such property at the time when the assessment fell due and (b) successors-in-title who took title when assessments were delinquent. The Declarant is not subject to assessments or the lien for assessments.
  - 4.3. Purpose of Assessments. The assessments levied by the Association shall be used (a) for the purpose of promoting the health, safety, and welfare of Owners of the Property, and (b) for the improvement and maintenance of any property, services, and facilities devoted to this purpose. The assessments must provide for, but are not limited to, the payment of taxes on Association property and insurance maintained by the Association; the payment of the cost of repairing, replacing, maintaining and constructing, or acquiring additions to, the Common Property the payment of administrative expenses of the Association; the payment of insurance deductible amounts; the establishment of a reserve account for repair, maintenance and replacement of Common Property which must be replaced on a periodic basis; the payment of any professional services deemed necessary and desirable by the Board; and other amounts required by this Declaration or that the Board determines are necessary to meet the primary purposes of the Association. The assessments may provide, at the discretion of the Board, for the payment of other charges including maintenance, management, trash collection, sewer, and water charges.
  - Rate of Assessment. Assessments must be fixed at a pro rata rate for all Lots that have been sold or conveyed by the Declarant, based on the size of the Lots. The Association may levy assessments that do not exceed \$100.00 per acre per calendar year. Except as otherwise provided in Section 4.7, assessments in excess of that amount may be levied only if approved by Members having at least 66% of the total number of votes in the Association.
  - Special Assessments. In addition to the annual assessments, the Association may levy in any assessment year a special assessment, applicable to that year only to cover unbudgeted expenses or expenses in excess of those budgeted, including defraying, in whole or in part, the cost of any construction, reconstruction, repair or replacement of Common Property and any structures, fixtures and personal property related thereto. Except as otherwise provided in this Declaration,

STG\_835728.2

any special assessment must be approved by a majority vote of all Members. Special assessments shall be payable in such manner and at such times as determined by the Board, and may be payable in installments extending beyond the fiscal years in which the special assessment is approved.

- 4.6 Specific Assessments. Notwithstanding anything contained in this Declaration, the Association may, without Member approval, levy specific assessments against particular Lots to: (a) cover costs incurred in bringing such Lots into compliance with the Governing Documents; (b) cover costs incurred to provide any services to any particular Lots, including overhead and administrative costs; and (c) gover any costs incurred as a consequence of the conduct of the Owner or occupants of any Lot, their tenants, agents, contractors, employees, licensees, invitees, or guests.
- 4.7. Emergency Assessments. Notwithstanding anything contained in this Declaration, the Association may, without Member approval, levy emergency assessments in response to an emergency situation. Before it imposes or collects an emergency assessment, the Board must pass a resolution containing the written findings as to the necessity of such expenditure and why the expenditure was not, or could not have been reasonably foreseen or accurately predicted in the budgeting process. The resolution shall be distributed to the Members with the notice of the emergency assessment. If the emergency expenditure was created by an unbudgeted utility maintenance, or similar expense or increase, it must be discontinued if the expense is subsequently reduced or to the extent the next succeeding annual budget incorporates that increase into the annual assessment. An emergency situation is one in which the Board finds, in its discretion, (a) an expenditure required by an order of a court, to defend the Association in litigation, or to settle litigation; (b) an expenditure necessary to repair or maintain the Property or any part of it for which the Association is responsible where a threat to personal safety on the Property is discovered; (c) an expenditure necessary to repair, maintain, or cover actual Association expenses for the Property or any part of it that could not have been reasonably foreseen by the Board in preparing and distributing the pro forma operating budget (for example: increases in utility rates, landscape or maintenance contract services, attorney fees incurred in the defense of litigation, etc.); or (d) such other situations in which the Board reasonably finds that immediate action is necessary and in the Association's best interests.

#### 4.8. Date of Commencement of Assessments; Due Dates.

- The assessments provided for herein shall commence to accrue on the date of conveyance of a Lot to a bona fide purchaser. The first assessment shall be payable by the purchaser on the date of conveyance. There shall be no proration for partial years.
- (b) Except for emergency assessments which shall be due and payable when levied as provided in Section (4), the Board shall establish each year the annual assessment due date on which the assessment for that year shall be payable.
- (c) The Board must prepare a roster of Lot Owners in the Property and the assessments applicable thereto at the same time that it fixes the amount of the assessment. This

STG 835728.2

roster will be kept by the Secretary of the Association, who must record payments of assessments and allow inspection of the roster by any Lot Owner at reasonable times.

- (d) The Board must furnish upon demand a certificate signed by an officer of the Association setting forth whether the assessment on a specified Lot has been paid. Such certificates, when properly issued, shall be conclusive evidence of the payment of any assessment or fractional part thereof which is therein shown to have been paid. The Board may assess a reasonable charge, not to exceed any monetary limitations imposed by law, before furnishing this certificate.
  - 4.9. Effect of Non-Payment of Assessment: Remedies of the Association,
- (a) Interest, Late, and Other Fees. Any assessment not paid within 30 days after the date it is due is delinquent and shall bear interest from the due date at the rate of 18% per annum (or such lesser rate as the Board may set by resolution) until paid. In addition, the Board may assess a late fee for each delinquent assessment payment that shall not exceed 20% of the assessment. This late fee shall be calculated to compensate the Association for the accounting and other administrative costs of dealing with the delinquent assessment. In addition, there shall be added to the amount of any delinquent assessment the costs and expenses of any action, sale or foreclosure, and reasonable attorney fees incurred in enforcing and collecting said delinquent assessment. If these percentages are found to exceed those amounts allowed by law then the maximum percentage amounts allowed by law shall be used.
- (b) Remedies. To enforce this Article, the Board may, in the name of the Association, take one or more of the following actions:
  - (i) bring argiction at law against the Owner personally obligated to pay any such delinquent assessment without waiving Association's lien for the assessment;
  - (ii) toreclose the lien against the Lot in accordance with the laws of the State of Utah applicable to the exercise of powers of sale in deeds of trust of the foreclosure of mortgages, or in any other manner permitted by law, to the same extent as though the Association lien was a trust deed;
  - (iii) restrict, limit, or totally terminate any or all services performed by the Association on behalf of the delinquent Owner;
  - (iv) if the Owner is leasing the Owner's Lot or any building thereon, in whole or in part, the Board may demand that the Owner's tenant pay to the Association all future lease payments due to the Owner, beginning with the next monthly or other periodic payment, until the amount due to the Association is paid;
  - (v) suspend the voting rights of the Owner for any period during which any assessment or portion thereof remains unpaid; and

- record a lien against the Owner's Lot on any payment more than 60 days past due with cost of such being added to the Owner's account.
  - 4.10 Power of Sale. A power of sale is hereby conferred upon the Association that it may exercise. Under this power of sale the Lot of an Owner may be sold in the manner provided by Utan law pertaining to deeds of trust as if said Association were beneficiary under a deed of trust. The Association may designate any person or entity qualified by law to serve as Trustee for purposes of power of sale foreclosure. The trustee shall have the power of sale of the Property including the Lots and all improvements to the Lots for the purpose of securing payment of assessments and other sums due under the terms of this Declaration. The Board may change the trustee at any time by recording a substitution of trustee with the Washington County Recorder.
  - Subordination of the Lien to Mortgages. The lien of the assessments provided for herein shall be subordinate to the lien of any first mortgage held by an institutional lender. Sale or transfer of any Lot shall not affect the assessment lien. The sale or transfer of any Lot pursuant to foreclosure of any such first mortgage, or any proceeding in lieu thereof, shall extinguish the assessment lien as to payments which became due prior to such sale or transfer. No sale or transfer. however, shall relieve a Lot or Owner from personal liability for assessments coming due after the Owner takes title or from the lien of such later assessments.

#### ARTICE 5

# ARCHITECTURAL REGULATIONS, STANDARDS, AND GUIDELINES

- Architectural Control Committee. There is hereby created an Architectural Control Committee ("ACC") to administer to the provisions of this Article (5.)
- Appointment and Membership. The ACC shall consist of a minimum of (a) three persons. During the Development Phase, the Declarant shall be entitled to appoint all members of the ACC. Thereafter, the ACC shall consist of the Board or of at least three persons appointed by the Board. If the Board fails to appoint the members of the ACC for whatever reason, the Board itself shall constitute the ACC.
- Procedural Rules and Regulations. The ACC may adopt reasonable rules and regulations for the conduct of its proceedings and to carry out its duties. The ACC may carry out its duties by conducting meetings which are open to other Lot Owners or may perform its reviews and carry its duties and functions on a less formal basis, so long as it adheres to the requirements of this Article of the ACC holds meetings it may fix the time and place for its regular meetings and such extraordinary meetings as may be necessary, and shall keep written minutes of its meetings, which shall be open for review and inspection upon request. The ACC shall, by majority vote, elect one of its members as chairman and one of its members as secretary and the duties of each will be such as usually appertain to such offices. Notice of meetings must

11

STG 835728.2

be given to Owners who have applications or matters pending before the ACC which the ACC intends to address at the particular meeting for which it is providing notice.

- General Requirements: ACC Approval Required. No structure may be placed, erected, of installed upon any Lot and no construction work may begin upon any Lot without the ACC's prior written approval.
- New Construction Modifications. Except as otherwise expressly provided for 5.3. herein, this Article applies to all new construction as well as any modifications, remodeling or rebuilding of any existing destroyed, or damaged structures within the Property.
- Exemptions from ACC Approval. No approval shall be required to repaint the 5.4. exterior of a structure in accordance with the originally approved color scheme or to rebuild in accordance with originally approved plans and specifications. But any deviation or change from the originally approved color scheme or plans and specifications shall require ACC approval.
- Submission of Plans and Materials. Prior to the commencement of any construction, the following shall be submitted to the ACC for consideration: (a) a complete set of building plans and specifications in electronic format; (b) a site or plot plan in electronic format showing setbacks, grading drainage patterns, floor elevations, landscaping, utilities and utility easements, roads, parking areas, loading and maneuvering areas, floor plans including cross section and elevations of all sides of the building structures or improvements, location and detail of signage, together with a colored rendering of the property; (c) completed application form; (d) application fee, if any is set by the ACC; (e) plan review fee; and (f) such other supporting material as the ACC deems necessary. The amount of the plan review fee shall be set by the ACC based on its estimate of the cost in time and money to complete the review process. The above submission will be deemed complete only when the ACC shall acknowledge receipt thereof to the capplicant in writing. However, no work shall commence unless and until the ACC provides written approval that such plans are in compliance with this Article and any rules, regulations for guidelines established pursuant to the authority of this Article.
- Expedited Application and Approval. The Declarant has the right to allow for an expedited approval process for any builder or contractor within the Property, which allowance shall be in Declarant's sole and absolute discretion.
- Changes after Approval IF an Owner desires to make any changes to the plans after approval by the ACC, the Owner must submit those changes to the ACC for approval in the same manner as approval of the original plans under this Article. The Owner may not proceed with such changes until approved by the ACC.
- 5.8. Rights of Approval. The ACC has the gight to approve or deny any plans and specifications and has the right, in so doing, to consider the suitability of any proposed building, the construction materials, the site upon which it is proposed to be erected, the harmony thereof with the surroundings, the effect the building or other structure may have on the outlook from

adjacent or neighboring property, and such other factors as the ACC deems appropriate to help maintain consistent, quality development within the Property. The ACC may restrict the use of metal in construction of any proposed improvement, fence, structure, or building. restrictions against metal, if imposed, are intended to enhance the appearance of buildings and other improvements on the Property for the mutual benefit of the Lot Owners.

- Time Frame for Action. The ACC shall make a determination on each application within 60 days after it acknowledges receipt of the complete submission as provided in Section To facilitate the application review process, the ACC may require a meeting with the applicant. The ACC may (i) approve the application, with or without conditions; (ii) approve a portion of the application and disapprove other portions, or (iii) disapprove the application. If the ACC fails to act within the 60-day time frame, the plans are deemed approved. But no approval, whether expressly granted or deemed granted, shall be inconsistent with the standards and guidelines set forth herein unless the ACC has granted a variance.
- No Waiver of Future Approvals. Each Owner acknowledges that the persons reviewing applications for ACC approval may change from time to time and that opinions on aesthetic matters, as well as interpretation and application of the applicable regulations, standards, and guidelines, may vary accordingly. In addition, each Owner acknowledges that it may not always be possible to identity objectionable features until work is completed, in which case it may be unreasonable to require changes to the improvements involved, but the ACC may refuse to approve similar proposals in the future. Approval of any applications or plans, or in connection with any other matter requiring approval, shall not be deemed to constitute a waiver of the right to withhold approval as to any similar applications, plans, or other matters later submitted for
- Architectural Standards. In addition to the design standards, restrictions, and guidelines established in this Article, the ACC may promulgate and maintain a list of standards for guidance in approving or disapproving plans and specifications pursuant to this Article.
- Inspection The ACC or its designated representatives may make periodic inspections to ensure that construction proceeds in accordance with the submissions approved by the ACC. Each Owner hereby grants to the ACC and its designated representatives an easement of access upon the Owner's Lot for this purpose. If an inspection reveals that any construction or improvement is not being performed in accordance with approved plans, the ACC has the authority to order such work cease and otherwise conform to the approved plans and may take such other enforcement action as it deems necessary.
- Variances. The ACC may authorize variances from compliance with any of its guidelines and procedures when circumstances such as topography, natural obstructions, hardship, or aesthetic or environmental considerations require. No variance shall (a) be effective unless in writing; (b) be contrary to the intent of this Declaration or any standards or guidelines established pursuant to the authority of this Declaration; or (c) preclude the ACC from denying a variance in other circumstances. For purposes of this Section, the inability to obtain approval of any

governmental agency the terms for the issuance of any permit, or the terms of any financing is not a hardship warranting a variance.

- 5.15. Certificate of Compliance. Any Owner may request that the ACC issue a certificate of architectural compliance certifying that there are no known violations of these design standards. restrictions, and guidelines. A request for a certificate of compliance must be in writing. The ACC must act upon a request within 30 days after receipt and may charge a reasonable administrative fee, not to exceed any monetary limitations imposed by law, for issuing such certificates. Issuance of such a certificate precludes the ACC from taking enforcement action with respect to any condition as to which the ACC had notice as of the date of such certificate.
- 5.16. Non-Diability: Waiver; Indemnification. Rules, regulations, standards, guidelines, and procedures established by the ACC are intended as a mechanism for maintaining and enhancing the overall aesthetics and character of the Property; they do not create any duty to any person or entity. As a result, when the ACC undertakes its review or provides any particular approxabor other decision on an application, it is not doing so for the purpose of ensuring the structural or mechanical integrity or soundness of approved construction or modifications; ensuring compliance with building codes and other governmental requirements; or ensuring that all structures are of comparable quality, value or size, of similar design, or aesthetically pleasing or otherwise acceptable to any Owner. Accordingly, the ACC shall bear no responsibility for ensuring any of the foregoing. The Declarant, the ACC, the Association, the Board, any committee, or member of any of the foregoing and each of their respective officers, directors, partners, members, predecessors, successors, assigns, parents, affiliates, subsidiaries, and the agents and employees of any of them shall not be held liable for, and each Lot Owner, for themselves and their successors, heirs, and assigns, hereby agrees to hold the foregoing harmless for: any soil conditions, drainage, or other general site work; any detects in plans revised or approved hereunder; any loss or damage arising out of the action, maction, integrity, financial condition, or quality of work of any contractor or its subcontractors, employees or agents, whether or not Declarant has approved or featured such contractor as a builder within Property; and any injury, damages, or loss arising out of the manner or quality or other circumstances of approved construction on or modifications to any structure.
- 5.17. Compliance with Law; Governmental Permit Required. No construction may begin until any required permit or approval is obtained from the appropriate governmental entity. The granting of a permit or approval by any governmental entity with respect to any matter does not affect the ACC's power to refuse to approve any such matter.
- 5.18. Compensation. Unless authorized by resolution of the Board, ACC members shall not receive any compensation for services rendered. ACC members are entitled to reimbursement for reasonable expenses they incur in connection with the performance of any Committee function or duty, but only if they submit documentation of those expenses to the Board within 30 days of incurring the expense." Professional consultants retained by the ACC may be paid such compensation as the ACC determines. The funds for such compensation may be paid as a

STG\_835728.2

Common Expense of the Association, from application or plan review fees, or funded by Declarant in its sole discretion.

- 5.19. ACC Enforcement. Any violation of this Article or any design standards, restrictions, guidelines, or any rule of the ACC may cause irreparable harm to the Property. Accordingly, to help ensure compliance with these matters and to at least partially compensate for any harm that may be done by noncompliance, the ACC may levy a violation assessment of up to \$500.00 per day against any Owner who violates this Article or any design standards, restrictions. guidelines, or any rule of the ACC. The ACC shall provide 15 days written notice and opportunity for the Owner to cure the violation prior to levying such violation assessment. The ACC shall be entitled to all attorney fees and costs incurred in enforcing this Article. All violation assessments and all attorney fees expenses, and costs incurred in collecting such violation assessments shall constitute a lien on the Owner's Lot, and shall also be a personal obligation of the Owner, enforceable at law, until such payment is made. Enforcement under this provision shall be in addition to any mechanism of enforcement provided in this Declaration or by applicable law.
- 5.20. Declarant Exemption. Declarant is exempt from this Article, as the same exists or as it may be amended, supplemented, or replaced in accordance with other provisions of the Declaration. Declarant is also exempt from the jurisdiction of the ACC.

#### ARTICLE 6 JSE RESTRICTIONS AND REQUIREMENTS

- 6.1. <u>Permitted Uses</u>. The Property is restricted to selected industrial, manufacturing, warehousing, commercial, and marketing enterprises that are compatible with the development and permitted by the applicable zoning ordinances. The Property is also restricted to aesthetically attractive and harmonious structures and improvements including landscaping as approved by the ACC.
- 6.2. Prohibited Uses. No part of the Property shall be used for any purpose or business that is prohibited by the zoning laws applicable to the Property at any given time. Further, the following uses, or any use substantially similar to any of the following, are expressly prohibited in the Property:
- Any use that violates any applicable federal, state, or local law, ordinance, (a) or regulation;
- Residential uses of any kind, except for the dwelling of watchmen or other (b) employees whose presence on the Property forms an integral part of the operation as approved by the Board;
  - The manufacture, storage, distribution, or sale of explosives;
  - (d) The storage or parking of any vehicle outside a building or other covered

structure for more than 60 consecutive days, especially in the case of a recycling facility.

- The storage of loose materials (such as rock, gravel, or sand) outside a (e) contained storage bunker;
- The storage of unsightly used construction or building materials or other (f) used personal property outside a building or other coverage structure for more than 60 consecutive
- Temporary structures or facilities such as office trailers and containers, (g) unless a permanent structure has been approved for a Lot in which event a temporary structure, as approved by the ACC, may be used during the period of active construction but not to exceed 12 months.
  - (h) Stock and feed yards:
- Food processing which involves the slaughter of animals or the use of (i) animal carcasses:
- The storage, treatment, disposal, or other use of Hazardous Substances; provided, however, that the storage, treatment, disposal of other use of Hazardous Substances as an incidental part of a manufacturing, food processing, transportation, or other business use shall not be prohibited so long as each such business conducted on the Property is in compliance with applicable Environmental Laws. As used herein, the term "Environmental Law" means any federal, state or local law, statute, ordinance or regulation pertaining to health, industrial hygiene or environmental conditions, including, without limitation, the Comprehensive Environmental Response, Compensation and Liability Act of 1980, 42 U.S.C. § 9604) et seq. ("CERCLA"); the Resource Conservation and Recovery Act of 1976, 42 U.S.C. § 6901, et seq. ("RCRA"); the Toxic Substances Control Act of 1976@15 U.S.C. § 2601, et seq. ("TSCA"); the Superfund Amendments and Reauthorization Act of 1986, Title III, 42 U.S.C. § 11001, et seq.; the Clean Air Act, 420.S.C. § 7401, et seq.; the Federal Water Pollution Control Act, 33 U.S.C. § 1251, et seq. The Safe Drinking Water Act, 42 U.S.C. § 300f, et seq.; and the Solid Waste Disposal Act, 42 U.S.C. §3251, et seq. As used herein, the term "Hazardous Substance" means any material, waste, pollutant or contaminant which may or could pose a risk of injury or threat to health of the environment, including, without limitation: (1) those substances included within the definitions of "hazardous substance", "hazardous waste", "hazardous material", "toxic substance", solid waste", or "poffutant or contaminant" in, or otherwise regulated by, CERCLA RERA, TSCA, the Hazardous Materials Transportation Act, 49 U.S.C. § 1801, et seq., or the regulations promulgated pursuant said laws; (2) those substances listed in the United States Department of Transportation Hazardous Materials Table (49 C.F.R. Part 302 and amendments thereto; (3) such other substances, materials, or wastes which are or become regulated or classified as hazardous or toxic under federal, state, or local laws or regulations; and (4) any material, waste, or substance which is (a) petroleum or refined petroleum products; (b) asbestos in any form; (c) polychlorinated biphenyls; (d) flammable explosives; (e) radio-active materials; or (f) radon;

- (k) Recreational or entertainment activities, including vehicular racing, spectator sports, performance events, exercise activities and any other similar activity or event inconsistent with traditional activities at an industrial park; and
  - Except as otherwise set forth herein, the manufacturing, storage, or sale of milk products or milk substitutes, including without limitation, milk, cheese, ice cream or yogurt products. Notwithstanding the above, this section shall not prohibit the manufacture, storage, or sale of milk products or milk spostitutes, which is either an incidental part of a permitted use or which is not a primary part of a permitted use. In addition, the real property described in Exhibit C attached hereto and incorporated herein by this reference ("the Premises") may be principally devoted to or primarity used for the manufacturing storage, or sale of milk products or milk substitutes, including without limitation, milk, cheese, ice cream or yogurt products; provided, however, that if such operation ceases for 24 consecutive months, except, as a result of force majeure, labor disputes, damage, destruction, construction or reconstruction activities, or reasons otherwise beyond the reasonable control of the occupant of the Premises, then this prohibition shall no longer be in force and effect and the then record owner of the Premises shall be required to file in the Official Records of Washington County, Utah, a certificate confirming the occurrence of such events and the nullification and termination of this prohibition.
  - 6.3. Oil and Mining Operations. Without the express prior written consent of State of Utah, acting through the School and Institutional Trust Lands Administration, no oil drilling, oil development operations, oil refining, quarrying, or mining operations of any kind shall be permitted upon or in any Lot or portion of the Property, nor shall any oil well, gas well, tank, tunnel, mineral excavation or shaft be permitted upon or in any such Lot or portion of the Property.
  - Performance Guidelines and Requirements. To further the intent of this Declaration, each Lot Owner must at all times keep the premises, buildings, improvements, and appurtenances on the Owner's of in a safe, clean, and sanitary condition. This includes the following:
  - Compliance with Laws. Lot Owners must comply in all respects with all government, health, fire, and police requirements and regulations.
  - (b) Waste; Garbage; Removal; Disposal. Lot Owners are responsible for removing at their own expense any rubbish of any character whatsoever which may accumulate on such site or Lot. There shall be no discharge at any point into any public or private sewage disposal system or stream or into the ground of any liquid or solid materials except in accordance with the regulations and standards established by the City of St. George, Utah, and other applicable state and federal laws. No Lot shall be used or maintained as a damping ground for rubbish, trash, garbage or any other waste. Such trash, rubbish, garbage or other waste shall not be kept except in sanitary containers. All dumpsters and other waste receptacles for the storage or disposal of such material shall be kept in a clean and sanitary condition, shall be screened as provided in Section 6.6 and shall be regularly emptied. No rubbish, trash, papers, junk, or other debris shall be burned upon any Lot.

- No individual water supply system shall be used or (c) Water Supply. permitted on any Dot or group of Lots unless such system is located, constructed and equipped in accordance with the requirements, standards and recommendations of the State Health Department. Approval of such system as installed shall be obtained from such authority.
  - Fencing. Fencing for an industrial site shall be at least six feet high. The Board shall determine whether chain link fencing will be adequate or whether opaque fencing such as masonry or chain link fencing with opaque slats is a necessity. The materials to be used for fencing will be subject to approval of the Board; however, wooden fencing is prohibited.
  - Minimum Area and Yard Spaces. No building may be erected or located in areas designated by ordinance as setback areas. Provided, however, the minimum setback distance from 3950 South Street for the presently-existing building on Lot No. 20 is reduced from sixty feet (60') to forty-five feet (45'). All future construction on Lot No. 20 is subject to the 60-foot setback. The maximum ratio of building coverage to the total Lot area shall not exceed forty percent (40%). The actual ratio of building coverage to the total Lot area will be subject to the approval of the Board. The front yard spaces required by the set-backs provided in this section shall contain only paved walks, paved driveways, parking lots, lawns and landscaping
  - External Appearance. All significantly exposed and noticeable projections outside 6.6. of any building, including mechanical and electrical equipment, cooling towers, transformers, ducts, vents, etc., and all dumpsters and other waste receptacles shall, to the extent reasonably possible, be screened from public view by appropriate enclosures. This restriction does not apply to communications equipment. All plans submitted to the Board for approval shall show such projections and enclosures. If subsequent changes or additions are made to such projections or waste receptacles, the Board may require additional screening to be installed. The Board may allow an exception to the screening requirement for a Lot Owner where the installation of such screening is impractical for that Lot Owner's particular type of business and would work an unreasonable and unwarranted hardship on the Lot Owner, provided, however, that the lack of screening does not unreasonably detract from the general appearance of the Property.
  - Loading Docks. No loading dock shall be constructed facing on any public street unless such loading dock and every part thereof is at least 75 feet inside the right-of-way line of the street on which such loading dock fronts.

# Landscaping.

Declarant will install entryway landscaping along the boundary of the (a) Broperty with River Road. Said landscaping shall be within the City of St. George right-of-way and shall be maintained by the City of St. George. Any such landscaping shall comply with any requirements imposed by the City of St. George. No Owner shall in any way interfere with this entryway landscaping except as necessary for ingress and egress as may be set forth in approved plans.

STG\_835728.2

- Not less than five percent of the total Lot area (Lot area does not include any land outside of the boundaries of the Lot) shall be landscaped, with the majority of the landscaping being located in the front and side areas of the Lot. Landscaping shall mean decorative plazas, pools, or the planting of grass, shrubs, or trees, or other comparable surface cover, such as rock mulch, chat or decorative rock. Plain gravel areas of road base of common rock are not considered as acceptable ground cover. At least fifty percent (50%) of the landscaping shall be covered, at maturity, with green grass, shrubs or trees, which shall be adequately watered with an automatic watering system. The landscaping plans shall be subject to approval by the ACC. Such landscaped areas, as approved shall be maintained at all times by the Owner, and shall at all times be kept adequately watered mowed, trimmed and planted All parking and landscaped areas shall be kept safe, clean and attractive.
  - All grounds and exterior areas shall be improved and maintained according to the following standards:
    - Landscape irrigation, drainage, and planting shall be an integral part (i) of the project design and construction plans submitted to the ACC for approval;
    - All grounds and exterior areas shall be clean, neat and properly (ii) maintained at regular intervals; and
      - All fencing material shall be permanent and properly maintained.
  - To provide for an overall aesthetic project, Lots that face River Road or other major arterial road may be subject to additional specific landscaping and/or fencing standards that will coordinate the Lot landscaping with the entryway landscaping referenced in 6.11(a).
  - 6.9. Each Owner shall provide adequate off-street parking to Parking. accommodate all parking needs for the Lot. Without limiting the generality of the foregoing and subject to different parking requirements and limitations determined by the Board, parking shall be provided on the basis of one square foot (1 sq. ft.) parking area for every square foot of building area, with provision for one (1) parking space for every vehicle used in conducting the business, and four (4) parking spaces for every five (5) employees working on the largest shift, together with adequate visitor parking. Owners shall not permit their employees or tenants to regularly park during business hours on public streets within the boundaries of the Property. All parking and storage areas shall be covered with a hard, dust-free payed surface (properly maintained concrete or hot-mixed asphalt surfaces, only). Vehicular access to a parking area shall be permitted only by paved access roadways. Parking structures shall not be calculated as building area. Any parking in the from of buildings (public street side) shall be limited to visitor's and short-term (less than twenty four (24) consecutive hours) employee parking only.
  - 6.10. Signs No sign shall be erected or maintained on the Property except in conformity with the St. George City ordinances.

Number of Tenants or Users Per Lot. To more effectively maintain quality and consistency on the Property as an industrial development, it is the intention of this Declaration that any Lot consisting of less than three acres shall not be occupied or used by more than two occupants, businesses, users, or tenants, unless exceptional conditions warrant it. Accordingly, no Lot shall be occupied or used simultaneously by more than two occupants, businesses, users or tenants without the specific written consent of the Board for each instance. The decision of the Board in each case shall be based on its evaluation and determination that the proposed occupancy, businesses or uses are consistent with the Property as an industrial development and do not detract from the industrial character of the Property. And in no event shall any Lot be occupied or used by more than one occupant, business, user, or tenant per half-acre.

#### **ARTICLE** INSURANCE

- Liability Insurance. In addition to fire and casualty insurance on the Common Property (if any) as provided in Section 2.5(c), the Board shall obtain a comprehensive policy of public liability insurance covering all of the Common Property for personal or bodily injury and property damage that results from the operation, maintenance, or use of the Common Property. Liability insurance policies obtained by the Association shall contain a "severability of interest" clause or endorsement which shall preclude the insorer from denying the claim of an Owner because of negligent acts of the Association or other Owners.
- 7.2. Fidelity Insurance. The Board may elect to obtain fidelity coverage against dishonest acts on the part of managers, Directors, officers, employees, volunteers, management agents of others responsible for handling funds held and collected for the benefit of the Owners. In procuring fidelity insurance, the Directors must seek a policy that (1) names the Association as obligee or beneficiary, (2) is written for at least the sum of (i) three months' operating expenses and (ii) the maximum reserves of the Association which may be on deposit at any time, and (3) contains waivers of any defense based on the exclusion of persons who serve without compensation from any definition of "employee."
- Directors and Officers Liability Insurance. The Board may elect to obtain directors 7.3. and officers liability insurance to protect them against damages resulting from alleged or actual wrongful acts they may have commit in their positions, including any actual or alleged error, misstatement, omission, misleading statement, or breach of duty.
- Annual Review of Policies. The Board must review all insurance policies at least annually to determine whether the coverage in the policies is adequate. The Board may to the extent it deems necessary to more fully protect and insure the Association and its property or to otherwise comply with evolving laws and insurance standards, modify the coverage standards set forth in this Article without the need to amend this Declaration.

STG\_835728.2

7.5. Insurance by Owner. Each Owner must carry such insurance as it deems appropriate on the Owner's Lot, personal property, and any easement areas.

#### **ARTICLE 8** <u>ENFORCEMENT</u>

- Violations Deemed a Nuisance. Every violation of this Declaration or any rule or regulation established pursuant to the authority of this Declaration is deemed a nuisance and subject to all the remedies provided for the abatement or correction of the violation provided for in this Declaration or by law or equity.
- 8.2. Legal Action Authorized. The Association, through the Board, the Declarant, and any Lot Owner, has the right to enforce, by any proceeding at law or in equity, all provisions of this Declaration or any rule or regulation established pursuant to the authority of this Declaration. including all charges and liens now or hereafter imposed pursuant to the authority of this Declaration, against any persons or entities violating or attempting to violate any provision of this Declaration or any rule or regulation established pursuant to the authority of this Declaration, to restrain or abate or otherwise recover damages for the violation, and against the land to enforce any charge or lien created by this Declaration. In addition to taking legal action, the Declarant and the Board shall have the right to grant variances and stay enforcement proceedings against any Lot Owner, on a case-by ease basis, when they determine such action is in the best interests of the Association. Notwithstanding the foregoing, no bot Owner is authorized to initiate legal action over any plan approved by the ACC in accordance with the provisions of Article 5.
- Fines and Penalties. The Board may levy a fine or penalty against any Lot Owner who fails to refrain from violating this Declaration or any rule or regulation established pursuant to the authority of this Declaration. Such fine or penalty shall be in an amount that is specifically provided for in a fine schedule adopted, and amended from time to time, by the Board. The Board may establish time frames and requirements for written notice, hearings, and cure periods, for Owners in violation prior to Tevying such fine or penalty which notice shall be at least 48 hours. Any fine or penalty lexical by the Directors that is not paid within 15 days (such time period shall be stayed should the Governing Documents provide for any period to cure or for appeal) shall be recoverable by the Association in the same manner as an assessment under Article 4, and shall create a lien in favor of the Association against the Owner's Lot in the same manner as an assessment
- Attorney Fees and Costs. The prevailing party (in any action to enforce this ( Declaration or any rule or regulation established pursuant to the authority of this Declaration shall be entitled to an award of reasonable attorney fees and costs incurred in such action.
- 8.5. All the remedies set forth in this Declaration are Nonexclusive Remedies. cumulative and not exclusive to any others provided in the Governing Documents or by law.

**ARTICLE 9** 

STG 835728.2

# GENERAL PROVISIONS

- 9.1. Constructive Notice and Acceptance. Every person who now or hereafter owns or acquires any right, title, or interest in or to any portion of the Property is and shall be conclusively deemed to have consented and agreed to every term, covenant, condition, and restriction contained herein whether or not this Declaration s referenced in the instrument by which such person acquired an interest in the Property
  - 9.2. Additional Property May be subjected to these covenants, conditions and restrictions by the Declarant. Declarant shall indicate its intent to have such property bound by these covenants, conditions and restrictions on the plat of such property, or by recording an additional set of covenants, conditions and restrictions, and thereafter such additional property shall be deemed annexed to, and considered as part of, the Property in all respects. This right of the Declarant shall be assignable to one or more assignees.
  - Duration of Restrictions The covenants, conditions and restrictions contained herein shall run with and bind the land for a period of twenty (20) years from the date this document is recorded, after which time said covenants, conditions and restrictions shall be automatically extended for successive periods of ten (10) years each, subject to amendment as herein set forth.
  - 9.4. Construction and Amendment. The provisions of these covenants, conditions, and restrictions shall be liberally construed to effect all of their intended purposes. During the Development Phase, this Declaration may be modified, amended or repealed in whole or in part at any time and from time to time by the Declarant or its successor or assigns by recorded instrument. After the Development Phase, this Declaration may be modified or amended, as to the whole of said Property or any portion thereof, with the written consent of Owners having sixty-five percent (65%) of the votes in the Association, provided however that so long as Declarant owns a Lot, no such modification shall be effective without Declarant's written consent. Any other terms of provisions in this Declaration to the contrary notwithstanding, this Declaration may not be modified or amended in any manner that adversely affects the use or enjoyment of the real property described in Exhibit 160"), which is attached hereto and incorporated herein by this reference, as a facility for glass fabrication in any material respect without the prior written consent of the Owner of Lot 160, which consent the Owner may withhold in the Owner's sole discretion. For purposes of this paragraph, "glass fabrication" uses shall include, but shall not necessarily be limited to cutting, heat treating, coating Jaminating and insulating glass as well as related and ancillary warehouse, inside and outside storage and office uses and purposes.
  - Interpretive Conflicts. In the event of any conflict between the provisions of this Declaration, the Articles, and or the Bylaws, the provisions of this Declaration shall control. In all cases of conflict between any Association or committee rule and/or regulation and this Declaration, the Articles or Bylaws, this Declaration, the Articles, and Bylaws shall control.
  - Notices. Any notice required to be sent under the provisions of this Declaration shall be deemed to have been properly sent when deposited in the U.S. Mail, postpaid, to the last

05/03/2019 02:05:55 PM 20190016864 Page 24 of 33 Washington County **DECLARANT:** STATE OF UTAH ACTING THROUGH THE SCHOOL AND INSTITUTIONAL TRUST LANDS ADMINISTRATION Director STATE OF UTAH **©**OUNTY OF SALT LAKE •) foregoing instrument was acknowledged before me this 2019, by Durid Live , Director. Address: My Commission Expires: STG\_835728.2



201,90016864 05/03/2019 02:05:55 PM Page 26 of 33 Washington County 

L.R. POPE ENGINEERING INC 1240 E 100 S, STE 15B ST. GEORGE, UTAH 84790

# DESCRIPTION OF TOTAL AREA OF FORT PIÈRCE BUSINESS PARK INCLUDING PARK AREA

7°OPE E 1240 E 100 S, 8T. GEORGE, 435-628-1676 Beginning at the West & Corner of Section 21, Township 43 South, Range 15 West, Salt Lake Base and Meridian and running thence South 8846'43" East 2 633-40 feet along the Center Section Line to the Center & Corner of said Section 21; thence South 01 10 30 West along the Center Section Line 2367.95 feet to the South 14 Corner of said Section 21; thence North 8843'16" West 689.52 feet along the Section Line; thence South 69"27"26" West 5250.57 feet; the nce North 74"35"33" West 2406.94 feet to a point on a 2940.00 foot radius curve to the left (bearing to radius point is N 7618'52" W) thence Northwesterly through a central angle of 40°15'23" and 2065.86 feet along the arc of sald curve; thence North 000'00" West 973.97 feet; thence North 90'00'00 West 923.90 feet; thence South 88'51'09" West 180,00 feet to the point of a 730.00 foot radius curve to the left thence Southwesterly through a central engle of 3624'07" and along the arc of said curve 463.79 feet thence North 0301'15" West 553.72 feet thence South 8900 '17" West 495.29 feet, thence North (226'14" West 566.345 feet; thence North 3827'30" West 726.46 feet; thence North 2103'22" West 756.68 feet; thence North 56'22'01" East 1616.065 feet; thence North 55'38'13" East 210.18 feet; thence North 4357'59" East 653.25 feet; thence South 4507'03" East 430.38 55'38'13" East 210.18 feet; thence North 43'57'59" East 653.25 feet; thence South 45'07'03" East 430.38 feet; thence South 82'57'28" East 500.45 feet; thence North 54'35'35" East 628.51feet; thence North 61'03'35" East 582.54 feet; thence North 65'4'20" W est 345.90 feet; thence North 41'26'40" East 200.93 feet; thence North 65'09'47" East 499.37 feet; thence North 51'04'03" East 510.64 feet; thence South 63'57'53" East 107'65' feet; thence South 84'50'13" East 438.70 feet; thence North 89'46'50" East 325.83 feet; thence South 70'07'51" East 436.36 feet; thence North 46'02'58" East 480.21 feet; thence North 15'6'52" E ast 835.98 feet; thence South 68'23'24" East 372.86 feet; thence North 15'6'55' East 548.37 feet; thence North 026'19" West 214.21 feet; thence North 88'43'08" West 248.57 feet; thence North 0'14'53" E ast 237.71 feet; thence North 40'21'58" East 380.67 feet; thence South 88'03'39" East 189.45 feet to a point on the West Right of Way Line of River Road: feet, thence South 88'03'39" East 189.45 feet to a point on the West Right of Way Line of River Roed; thence South 139'25" East 470.54 feet along said right of way to the point of a 7340.53 foot radius curve to the right; thence Southeasterly through a central angle of 152'16" and along the arco said curve 239.72 leet to the point of a 2820.00 foot radius compound curve to the right; thence southwesterly through a central angle of 24 53 23" and along the arc of said curve 1225.03 feet; thence teaving the West side of River Road and running thence South 65'03'46" East 100.00 feet to a point on the East Right of Way Line for River Road, said point also being on a 25.00 foot radius curve to the left (bearing to radius point is S 65 03'46" E); thence southeasterly through a central angle of 11343 12 and along the arc of said cur ve 49.62 feet to a point of tangency on the North Right of Way Line to 3950 South Street; thence South 88°47'28" East 1891 63 feet along said Right of Way Line to the Northeast Corner of 1630 East Street; thence South 1°10'45 West 1320.62 feet along East Right of Way Line for 1630 East Street to the Southeast Corner of Section 17, Township 43 South, Range 15 West, Salt Lake Base and Meridian and running thence South 1"10"62" West 2639.38 feet along the Section Line to the point of beginning.

Containing 1,333.95 acres

# Together with the following 50 foot wide described construction easement area:

Beginning at the South 1/4 Corner of Section 21, Township 43 South, Range 15 West, Sait Lake Base and Meridian and running thence North 8843'16" West 689.52 feet along the Section Line; thence South 69°27'26" West 5250.57 feet; thence So uth 74°35'33" West 1414.44 feet to a point on the East Right of Way Line for River Road; thence South 1574 27" West 50.00 feet; thence leaving the East Right of Way Line for River Road and running South 743533" East 1430.66 feet; thence North 692726" East 5257.15 feet; thence South 8833 16" East 679.98 feet; thence North 1°10'30" East 50:00 feet to the point of beginning.

**REVISED 3-25-15** prepared by L. Ried Pope PE, PLS 

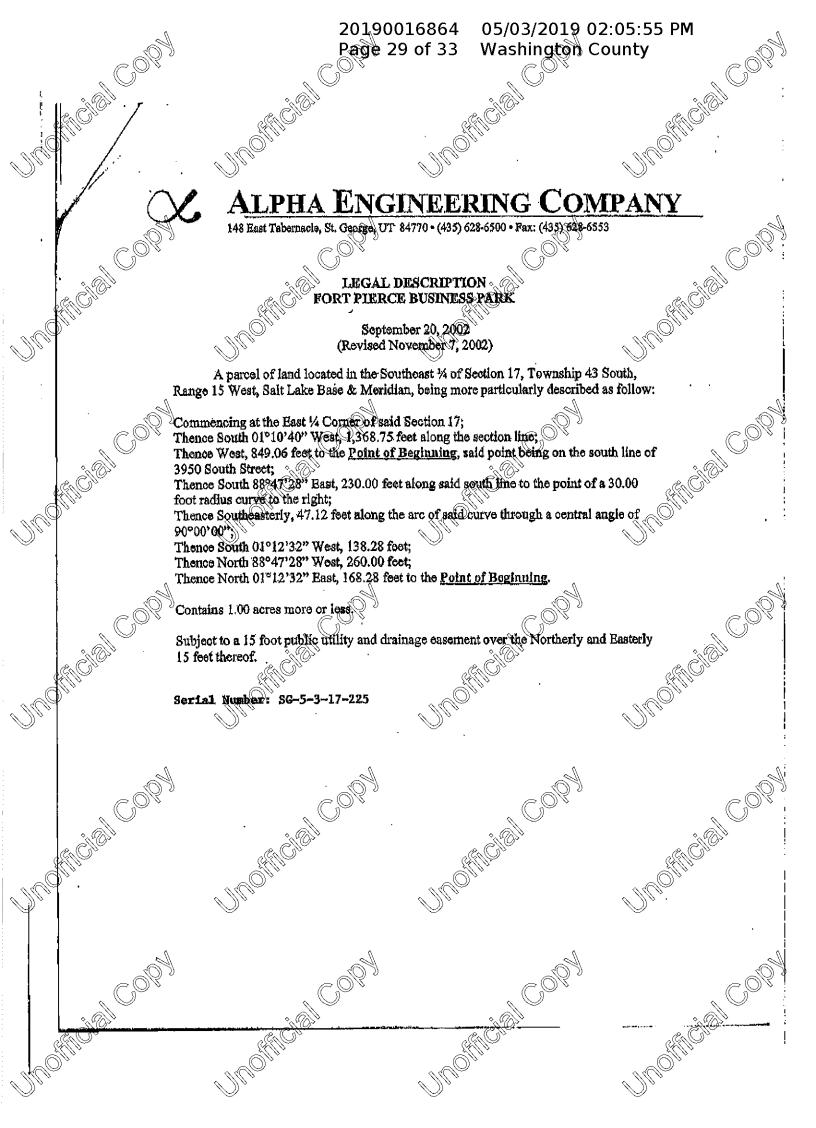
20190016864 Page 27 of 33

05/03/2019 02:05:55 PM Washington County

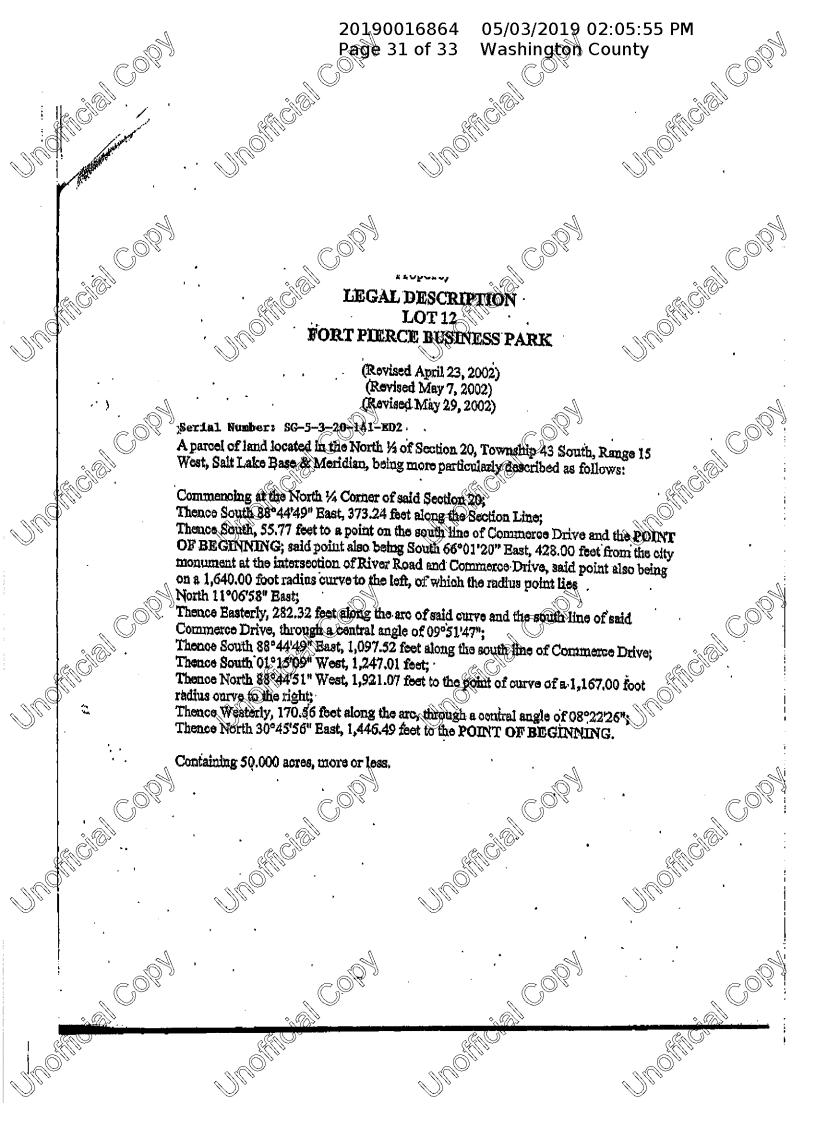
SG-5-3-19-145 SG-5-3-20-331 SG-5-3-20-340 SG-5-3-20-340 SG-5-3-20-342-CD SG-5-3-20-312-CD SG-5-3-17-221 SG-5-3-17-221 SG-5-3-17-221 SG-5-3-17-224 SG-5-3-17-223 SG-5-3-17-224 SG-5-3-17-223 SG-5-3-17-223 SG-5-3-17-223 SG-5-3-17-224 SG-5-3-17-224 SG-5-3-17-224 SG-5-3-17-223 SG-5-3-17-224 SG-5-3-17-223 SG-5-3-17-220-ED1 SG-5-3-17-231-ED2 SG-5-3-17-231-ED2 SG-5-3-17-231-ED2 SG-5-3-17-231-ED2 SG-5-3-17-231-ED2 SG-5-3-19-130 SG-5-3-19-130 SG-5-3-19-130 SG-5-3-20-412-ED2 SG-5-3-20-412-ED2 SG-5-3-20-414-ED2 SG-5-3-20-111-ED3 SG-5-3-20-111-ED3 SG-5-3-20-111-ED3 SG-5-3-20-110-ED3 SG-5-3-20-112-ED3 SG-5-3-20-120-CD		201900168 Page 27 of
\$G-5-3-17-2205-ED3 \$G-5-3-21-342-CD \$G-5-3-19-144 \$G-5-3-19-143 \$G-5-3-19-241 \$G-5-3-19-113-CD2 \$G-5-3-19-114-CD2 \$G-5-3-19-114-CD2 \$G-5-3-19-114-CD2 \$G-5-3-17-221 \$G-5-3-17-222 \$G-5-3-17-224 \$G-5-3-17-223 \$G-5-3-17-223 \$G-5-3-17-223 \$G-5-3-17-223 \$G-5-3-17-223 \$G-5-3-17-223 \$G-5-3-19-126 \$G-5-3-19-138 \$G-5-3-19-138 \$G-5-3-20-451 \$G-5-3-19-138 \$G-5-3-20-451 \$G-5-3-17-220-ED1 \$G-5-3-17-220-ED1 \$G-5-3-17-220-ED1 \$G-5-3-17-220-ED1 \$G-5-3-17-220-ED1 \$G-5-3-19-127 \$G-5-3-19-127 \$G-5-3-19-129-CD2 \$G-5-3-19-130 \$G-5-3-20-411-ED2 \$G-5-3-20-413-ED2 \$G-5-3-20-413-ED2 \$G-5-3-20-413-ED2 \$G-5-3-20-413-ED2 \$G-5-3-20-413-ED2 \$G-5-3-20-411-ED2 \$G-5-3-20-411-ED2 \$G-5-3-19-130 \$G-5-3-20-411-ED2 \$G-5-3-20-411-ED2 \$G-5-3-19-130 \$G-5-3-20-411-ED2 \$G-5-3-20-411-ED2 \$G-5-3-20-411-ED3 \$G-5-3-20-111-ED3		
\$G-5-3-17-2205-ED3 \$G-5-3-21-342-CD \$G-5-3-19-144 \$G-5-3-19-143 \$G-5-3-19-241 \$G-5-3-19-113-CD2 \$G-5-3-19-114-CD2 \$G-5-3-19-114-CD2 \$G-5-3-19-114-CD2 \$G-5-3-17-221 \$G-5-3-17-222 \$G-5-3-17-224 \$G-5-3-17-223 \$G-5-3-17-223 \$G-5-3-17-223 \$G-5-3-17-223 \$G-5-3-17-223 \$G-5-3-17-223 \$G-5-3-19-126 \$G-5-3-19-138 \$G-5-3-19-138 \$G-5-3-20-451 \$G-5-3-19-138 \$G-5-3-20-451 \$G-5-3-17-220-ED1 \$G-5-3-17-220-ED1 \$G-5-3-17-220-ED1 \$G-5-3-17-220-ED1 \$G-5-3-17-220-ED1 \$G-5-3-19-127 \$G-5-3-19-127 \$G-5-3-19-129-CD2 \$G-5-3-19-130 \$G-5-3-20-411-ED2 \$G-5-3-20-413-ED2 \$G-5-3-20-413-ED2 \$G-5-3-20-413-ED2 \$G-5-3-20-413-ED2 \$G-5-3-20-413-ED2 \$G-5-3-20-411-ED2 \$G-5-3-20-411-ED2 \$G-5-3-19-130 \$G-5-3-20-411-ED2 \$G-5-3-20-411-ED2 \$G-5-3-19-130 \$G-5-3-20-411-ED2 \$G-5-3-20-411-ED2 \$G-5-3-20-411-ED3 \$G-5-3-20-111-ED3	SG-5-3-19-145	SG-5-3-20-311-CD
\$G-5-3-17-2205-ED3 \$G-5-3-21-342-CD \$G-5-3-19-144 \$G-5-3-19-143 \$G-5-3-19-241 \$G-5-3-19-113-CD2 \$G-5-3-19-114-CD2 \$G-5-3-19-114-CD2 \$G-5-3-19-114-CD2 \$G-5-3-17-221 \$G-5-3-17-222 \$G-5-3-17-224 \$G-5-3-17-223 \$G-5-3-17-223 \$G-5-3-17-223 \$G-5-3-17-223 \$G-5-3-17-223 \$G-5-3-17-223 \$G-5-3-19-126 \$G-5-3-19-138 \$G-5-3-19-138 \$G-5-3-20-451 \$G-5-3-19-138 \$G-5-3-20-451 \$G-5-3-17-220-ED1 \$G-5-3-17-220-ED1 \$G-5-3-17-220-ED1 \$G-5-3-17-220-ED1 \$G-5-3-17-220-ED1 \$G-5-3-19-127 \$G-5-3-19-127 \$G-5-3-19-129-CD2 \$G-5-3-19-130 \$G-5-3-20-411-ED2 \$G-5-3-20-413-ED2 \$G-5-3-20-413-ED2 \$G-5-3-20-413-ED2 \$G-5-3-20-413-ED2 \$G-5-3-20-413-ED2 \$G-5-3-20-411-ED2 \$G-5-3-20-411-ED2 \$G-5-3-19-130 \$G-5-3-20-411-ED2 \$G-5-3-20-411-ED2 \$G-5-3-19-130 \$G-5-3-20-411-ED2 \$G-5-3-20-411-ED2 \$G-5-3-20-411-ED3 \$G-5-3-20-111-ED3	SG-5-3-20-331	<i>1</i> /2 . 1
\$G-5-3-17-2205-ED3 \$G-5-3-21-342-CD \$G-5-3-19-144 \$G-5-3-19-143 \$G-5-3-19-241 \$G-5-3-19-113-CD2 \$G-5-3-19-114-CD2 \$G-5-3-19-114-CD2 \$G-5-3-19-114-CD2 \$G-5-3-17-221 \$G-5-3-17-222 \$G-5-3-17-224 \$G-5-3-17-223 \$G-5-3-17-223 \$G-5-3-17-223 \$G-5-3-17-223 \$G-5-3-17-223 \$G-5-3-17-223 \$G-5-3-19-126 \$G-5-3-19-138 \$G-5-3-19-138 \$G-5-3-20-451 \$G-5-3-19-138 \$G-5-3-20-451 \$G-5-3-17-220-ED1 \$G-5-3-17-220-ED1 \$G-5-3-17-220-ED1 \$G-5-3-17-220-ED1 \$G-5-3-17-220-ED1 \$G-5-3-19-127 \$G-5-3-19-127 \$G-5-3-19-129-CD2 \$G-5-3-19-130 \$G-5-3-20-411-ED2 \$G-5-3-20-413-ED2 \$G-5-3-20-413-ED2 \$G-5-3-20-413-ED2 \$G-5-3-20-413-ED2 \$G-5-3-20-413-ED2 \$G-5-3-20-411-ED2 \$G-5-3-20-411-ED2 \$G-5-3-19-130 \$G-5-3-20-411-ED2 \$G-5-3-20-411-ED2 \$G-5-3-19-130 \$G-5-3-20-411-ED2 \$G-5-3-20-411-ED2 \$G-5-3-20-411-ED3 \$G-5-3-20-111-ED3	SG-5-3-20-340	
SG-5-3-19-144 SG-5-3-19-241 SG-5-3-19-241 SG-5-3-20-315-CD SG-5-3-19-113-CD2 SG-5-3-19-114-CD2 SG-5-3-17-130-ED1 SG-5-3-17-323-ED1 SG-5-3-19-126 SG-5-3-19-138 SG-5-3-19-138 SG-5-3-19-142 SG-5-3-20-451 SG-5-3-20-451 SG-5-3-20-451 SG-5-3-20-451 SG-5-3-19-122 SG-5-3-19-122 SG-5-3-19-122 SG-5-3-19-122 SG-5-3-19-122 SG-5-3-19-122 SG-5-3-19-122 SG-5-3-19-129-CD2 SG-5-3-19-136 SG-5-3-19-140 SG-5-3-19-130 SG-5-3-19-140 SG-5-3-19-140 SG-5-3-19-130 SG-5-3-20-411-ED2 SG-5-3-19-130 SG-5-3-19-130 SG-5-3-19-130 SG-5-3-19-130 SG-5-3-19-130 SG-5-3-19-130 SG-5-3-19-130 SG-5-3-19-130 SG-5-3-19-130 SG-5-3-20-411-ED3	SG-5-3-17-2205-ED3	SG-5-3-20-312-CD
SG-5-3-19-143 SG-6-3-19-241 SG-5-3-19-13-CD2 SG-5-3-19-113-CD2 SG-5-3-19-114-CD2 SG-5-3-17-130-ED1 SG-5-3-17-228 SG-5-3-17-220-ED1 SG-5-3-19-138 SG-5-3-17-220-ED1 SG-5-3-20-411-ED2 SG-5-3-20-413-ED2 SG-5-3-20-414-ED2 SG-5-3-20-414-ED2 SG-5-3-20-111-ED3 SG-5-3-20-111-ED3 SG-5-3-20-111-ED3 SG-5-3-20-111-ED3 SG-5-3-20-112-ED3 SG-5-3-20-112-ED3 SG-5-3-20-112-ED3 SG-5-3-20-112-ED3 SG-5-3-20-112-ED3 SG-5-3-20-112-ED3 SG-5-3-20-112-ED3 SG-5-3-20-112-ED3 SG-5-3-20-112-ED3 SG-5-3-20-112-ED3 SG-5-3-20-112-ED3 SG-5-3-20-112-ED3 SG-5-3-20-112-ED3 SG-5-3-20-112-ED3	SG-5-3-21-342-CD	SG-5-3-20-313-CD
\$\begin{array}{c} \square\text{SG-5-3-19-241} \\ \text{SG-5-6-20-4312} \\ \text{SG-5-3-20-315-CD} \\ \text{SG-5-3-19-113-CD2} \\ \text{SG-5-3-19-113-CD2} \\ \text{SG-5-3-17-130-ED1} \\ \text{SG-5-3-17-130-ED1} \\ \text{SG-5-3-17-224} \\ \text{SG-5-3-17-224} \\ \text{SG-5-3-17-224} \\ \text{SG-5-3-17-224} \\ \text{SG-5-3-17-2211} \\ \text{SG-5-3-17-2211} \\ \text{SG-5-3-17-2211} \\ \text{SG-5-3-17-2211} \\ \text{SG-5-3-17-2211} \\ \text{SG-5-3-17-2221} \\ \text{SG-5-3-17-2221} \\ \text{SG-5-3-17-2223} \\ \text{SG-5-3-17-2224} \\ \text{SG-5-3-17-2224} \\ \text{SG-5-3-17-2223} \\ \text{SG-5-3-17-2224} \\ \text{SG-5-3-17-2224} \\ \text{SG-5-3-17-2224} \\ \text{SG-5-3-17-220-ED1} \\ \text{SG-5-3-19-12P-CD2} \\ \text{SG-5-3-19-12P-CD2} \\ \text{SG-5-3-19-12P-CD2} \\ \text{SG-5-3-19-12P-CD2} \\ \text{SG-5-3-19-12P-CD2} \\ \text{SG-5-3-19-240} \\ \text{SG-5-3-20-413-ED2} \\ \text{SG-5-3-20-414-ED2} \\ \text{SG-5-3-20-414-ED2} \\ \text{SG-5-3-20-414-ED2} \\ \text{SG-5-3-20-414-ED2} \\ \text{SG-5-3-20-111-ED3} \\ \text{SG-5-3-20-111-ED3} \\ \text{SG-5-3-20-111-ED3} \\ \text{SG-5-3-20-112-ED3} \\ \text{SG-5-3-20-113-ED3} \\ \text{SG-5-3-20-112-ED3} \\ SG-5-3-20-112	SG-5-3-19-144	SG-5-3-17-222
\$G-5-6-20-4312 \$G-5-3-20-315-CD \$G-5-3-19-113-CD2 \$G-5-3-19-113-CD2 \$G-5-3-17-120-ED1 \$G-5-3-17-130-ED1 \$G-5-3-17-323-ED1 \$G-5-3-20-416 \$G-5-3-20-435 \$G-5-3-19-126 \$G-5-3-19-128 \$G-5-3-19-128 \$G-5-3-19-128 \$G-5-3-19-128 \$G-5-3-17-220-ED1 \$G-5-3-17-220-ED1 \$G-5-3-17-220-ED1 \$G-5-3-17-220-ED1 \$G-5-3-17-220-ED1 \$G-5-3-17-220-ED1 \$G-5-3-17-220-ED1 \$G-5-3-17-220-ED1 \$G-5-3-17-220-ED1 \$G-5-3-17-220-ED1 \$G-5-3-17-220-ED1 \$G-5-3-17-220-ED1 \$G-5-3-17-220-ED1 \$G-5-3-17-220-ED1 \$G-5-3-19-127 \$G-5-3-19-127 \$G-5-3-19-128-CD2 \$G-5-3-19-128-CD2 \$G-5-3-19-128-CD2 \$G-5-3-19-128-CD2 \$G-5-3-19-128-CD2 \$G-5-3-19-128-CD2 \$G-5-3-19-128-CD2 \$G-5-3-19-128-CD2 \$G-5-3-19-128-CD2 \$G-5-3-20-414-ED2 \$G-5-3-20-414-ED2 \$G-5-3-20-414-ED2 \$G-5-3-20-414-ED2 \$G-5-3-20-414-ED2 \$G-5-3-20-414-ED2 \$G-5-3-20-111-ED3 \$G-5-3-20-111-ED3 \$G-5-3-20-111-ED3 \$G-5-3-20-112-ED3 \$G-5-3-20-112-ED3 \$G-5-3-20-12-ED3 \$G-5-3-20-12-ED3 \$G-5-3-20-12-ED3 \$G-5-3-20-12-ED3 \$G-5-3-20-12-ED3 \$G-5-3-20-12-ED3 \$G-5-3-20-12-ED3 \$G-5-3-20-12-ED3 \$G-5-3-20-12-ED3 \$G-5-3-20-12-ED3 \$G-5-3-20-12-ED3 \$G-5-3-20-12-ED3	SG-5=3-19-143	SG-5-3-(1)-221
SG-5-3-20-315-CD SG-5-3-19-113-CD2 SG-5-3-19-114-CD2 SG-5-3-17-130-ED1 SG-5-3-17-323-ED1 SG-5-3-20-416 SG-5-3-20-416 SG-5-3-19-126 SG-5-3-19-128 SG-5-3-19-133 SG-5-3-19-138 SG-5-3-19-138 SG-5-3-20-451 SG-5-3-20-451 SG-5-3-20-452 SG-5-3-17-220-ED1 SG-5-3-17-220-ED1 SG-5-3-17-220-ED1 SG-5-3-17-220-ED1 SG-5-3-17-220-ED1 SG-5-3-17-220-ED1 SG-5-3-17-220-ED1 SG-5-3-17-220-ED1 SG-5-3-17-220-ED1 SG-5-3-17-220-ED1 SG-5-3-17-220-ED1 SG-5-3-17-220-ED1 SG-5-3-17-220-ED1 SG-5-3-17-220-ED1 SG-5-3-17-220-ED1 SG-5-3-17-220-ED1 SG-5-3-17-220-ED1 SG-5-3-17-220-ED1 SG-5-3-19-129-CD2 SG-5-3-17-220-ED1 SG-5-3-19-129-CD2 SG-5-3-19-129-CD2 SG-5-3-19-128-CD2 SG-5-3-19-128-CD2 SG-5-3-20-413-ED2 SG-5-3-20-415 SG-5-3-20-415 SG-5-3-20-415 SG-5-3-20-415 SG-5-3-20-416-ED1 SG-5-3-20-416-ED1 SG-5-3-20-418-ED2 SG-5-3-20-419-CD SG-5-3-20-111-ED3 SG-5-3-20-111-ED3 SG-5-3-20-111-ED3 SG-5-3-20-111-ED3 SG-5-3-20-111-ED3 SG-5-3-20-112-ED3	ŞG-∄-3-19-241	SG-5-3-19-135
SG-5-3-19-113-CD2 SG-5-3-19-114-CD2 SG-5-3-17-30-ED1 SG-5-3-17-323-ED1 SG-5-3-20-416 SG-5-3-20-435 SG-5-3-19-126 SG-5-3-19-126 SG-5-3-19-138 SG-5-3-19-138 SG-5-3-19-138 SG-5-3-19-142 SG-5-3-20-451 SG-5-3-20-451 SG-5-3-20-451 SG-5-3-20-452 SG-5-3-20-452 SG-5-3-20-451 SG-5-3-19-127 SG-5-3-19-127 SG-5-3-19-129-CD2 SG-5-3-19-129-CD2 SG-5-3-19-129-CD2 SG-5-3-19-129-CD2 SG-5-3-19-129-CD2 SG-5-3-19-129-CD2 SG-5-3-19-129-CD2 SG-5-3-19-129-CD2 SG-5-3-19-129-CD2 SG-5-3-19-136 SG-5-3-19-140 SG-5-3-19-141 SG-5-3-19-140 SG-5-3-20-414-ED2 SG-5-3-20-414-ED2 SG-5-3-20-111-ED3 SG-5-3-20-111-ED3 SG-5-3-20-111-ED3 SG-5-3-20-111-ED3 SG-5-3-20-111-ED3 SG-5-3-20-112-ED3		SG-5-3-17-131-ED1
SG-5-3-19-114-CD2 SG-5-3-17-130-ED1 SG-5-3-17-323-ED1 SG-5-3-20-416 SG-5-3-20-435 SG-5-3-19-126 SG-5-3-19-133 SG-5-3-19-138 SG-5-3-19-142 SG-5-3-20-451 SG-5-3-20-451 SG-5-3-20-452 SG-5-3-20-452 SG-5-3-17-232-ED1 SG-5-3-17-233-ED1 SG-5-3-17-233-ED1 SG-5-3-19-127 SG-5-3-19-129-CD2 SG-5-3-19-128-CD2 SG-5-3-19-128-CD2 SG-5-3-19-128-CD2 SG-5-3-19-137 SG-5-3-19-138 SG-5-3-19-140 SG-5-3-19-139 SG-5-3-19-140 SG-5-3-19-140 SG-5-3-19-140 SG-5-3-19-130 SG-5-3-19-130 SG-5-3-19-130 SG-5-3-19-130 SG-5-3-19-130 SG-5-3-20-411-ED2 SG-5-3-20-410-ED2 SG-5-3-20-410-ED2 SG-5-3-20-410-ED2 SG-5-3-20-410-ED2 SG-5-3-20-410-ED2 SG-5-3-20-410-ED2 SG-5-3-20-411-ED2 SG-5-3-20-410-ED2 SG-5-3-20-411-ED2 SG-5-3-20-410-ED2 SG-5-3-20-411-ED2 SG-5-3-20-111-ED3 SG-5-3-20-111-ED3 SG-5-3-20-111-ED3 SG-5-3-20-111-ED3 SG-5-3-20-112-ED3 SG-5-3-20-112-ED3 SG-5-3-20-112-ED3 SG-5-3-20-112-ED3 SG-5-3-20-112-ED3 SG-5-3-20-112-ED3 SG-5-3-20-112-ED3 SG-5-3-20-112-ED3 SG-5-3-20-112-ED3 SG-5-3-20-112-ED3 SG-5-3-20-112-ED3 SG-5-3-20-112-ED3 SG-5-3-20-112-ED3	SG-5-3-20-315-CD	SG-5-3-17-225
SG-5-3-17-130-ED1 SG-5-3-17-323-ED1 SG-5-3-20-416 SG-5-3-20-435 SG-5-3-19-126 SG-5-3-19-133 SG-5-3-19-142 SG-5-3-19-142 SG-5-3-20-451 SG-5-3-20-452 SG-5-3-20-452 SG-5-3-20-452 SG-5-3-20-452 SG-5-3-17-231-ED1 SG-5-3-17-231-ED1 SG-5-3-17-231-ED1 SG-5-3-19-127 SG-5-3-19-129-CD2 SG-5-3-19-129-CD2 SG-5-3-19-128-CD2 SG-5-3-19-128-CD2 SG-5-3-19-129-CD2 SG-5-3-19-129-CD2 SG-5-3-19-129-CD2 SG-5-3-19-129-CD2 SG-5-3-19-136 SG-5-3-20-414 SG-5-3-20-415-ED1 SG-5-3-20-410-ED2 SG-5-3-20-412-ED2 SG-5-3-20-412-ED2 SG-5-3-20-412-ED2 SG-5-3-20-111-ED3 SG-5-3-20-111-ED3 SG-5-3-20-111-ED3 SG-5-3-20-111-ED3 SG-5-3-20-111-ED3 SG-5-3-20-111-ED3 SG-5-3-20-111-ED3 SG-5-3-20-111-ED3 SG-5-3-20-111-ED3 SG-5-3-20-111-ED3 SG-5-3-20-111-ED3 SG-5-3-20-111-ED3 SG-5-3-20-111-ED3 SG-5-3-20-111-ED3 SG-5-3-20-111-ED3 SG-5-3-20-112-ED3 SG-5-3-20-112-ED3 SG-5-3-20-112-ED3 SG-5-3-20-112-ED3 SG-5-3-20-112-ED3 SG-5-3-20-112-ED3 SG-5-3-20-112-ED3 SG-5-3-20-112-ED3 SG-5-3-20-112-ED3 SG-5-3-20-112-ED3 SG-5-3-20-112-ED3 SG-5-3-20-112-ED3 SG-5-3-20-112-ED3 SG-5-3-20-112-ED3 SG-5-3-20-112-ED3 SG-5-3-20-112-ED3 SG-5-3-20-112-ED3	SG-5-3-19-113-CD2	SG-5-3-17-224
SG-5-3-17-323-ED1 SG-5-3-20-416 SG-5-3-20-435 SG-5-3-19-126 SG-5-3-19-133 SG-5-3-19-138 SG-5-3-19-142 SG-5-3-20-451 SG-5-3-20-451 SG-5-3-20-452 SG-5-3-17-323-ED1 SG-5-3-17-323-ED1 SG-5-3-17-323-ED1 SG-5-3-17-323-ED1 SG-5-3-19-127 SG-5-3-19-129-CD2 SG-5-3-19-128-CD2 SG-5-3-19-128-CD2 SG-5-3-19-128-CD2 SG-5-3-19-137 SG-5-3-19-138 SG-5-3-19-240 SG-5-3-19-134 SG-5-3-19-134 SG-5-3-19-134 SG-5-3-19-134 SG-5-3-19-134 SG-5-3-19-134 SG-5-3-19-134 SG-5-3-19-136 SG-5-3-19-130 SG-5-3-19-130 SG-5-3-19-130 SG-5-3-20-414-ED2 SG-5-3-19-130 SG-5-3-20-424-CD SG-5-3-19-136 SG-5-3-20-424-CD SG-5-3	SG-5-3-19-114-CD2	SG-5-3-17-229
SG-5-3-20-416 SG-5-3-20-435 SG-5-3-19-126 SG-5-3-19-133 SG-5-3-19-138 SG-5-3-19-142 SG-5-3-20-451 SG-5-3-20-451 SG-5-3-17-220-ED1 SG-5-3-17-332-ED2 SG-5-3-17-235-ED1 SG-5-3-19-127 SG-5-3-19-128-CD2 SG-5-3-19-137 SG-5-3-19-137 SG-5-3-19-130 SG-5-3-19-141 SG-5-3-19-130 SG-5-3-20-414-ED2 SG-5-3-20-414-ED2 SG-5-3-20-414-ED2 SG-5-3-20-414-ED2 SG-5-3-20-419-CD SG-5-3-19-136 SG-5-3-20-424-CD SG-5-3-20-424-CD SG-5-3-20-424-CD SG-5-3-20-424-CD SG-5-3-20-424-CD SG-5-3-20-424-CD SG-5-3-20-424-CD SG-5-3-20-424-CD SG-5-3-20-112-ED3 SG-5-3-20-210-ED3	SG-5-3-17-130-ED1	SG-5-3-17-2211
SG-5-3-420-435 SG-5-3-19-126 SG-5-3-19-133 SG-5-3-19-138 SG-5-3-19-142 SG-5-3-20-451 SG-5-3-20-451 SG-5-3-17-2201-ED1 SG-5-3-17-2201-ED1 SG-5-3-17-2202-ED1 SG-5-3-19-127 SG-5-3-19-127 SG-5-3-19-129-CD2 SG-5-3-19-128-CD2 SG-5-3-19-128-CD2 SG-5-3-19-137 SG-5-3-19-137 SG-5-3-19-130 SG-5-3-20-414-ED2 SG-5-3-19-130 SG-5-3-19-140 SG-5-3-19-130 SG-5-3-20-414-ED2 SG-5-3-19-130 SG-5-3-20-414-ED2 SG-5-3-20-414-ED2 SG-5-3-20-414-ED2 SG-5-3-20-414-ED2 SG-5-3-20-414-ED2 SG-5-3-20-414-ED2 SG-5-3-20-111-ED3	SG-5-3-17-323-ED1	SG-5-3-17-228
\$G-5-3-19-126 \$G-5-3-19-133 \$G-5-3-19-138 \$G-5-3-19-142 \$G-5-3-20-451 \$G-5-3-20-452 \$G-5-3-17-332-ED2 \$G-5-3-17-332-ED2 \$G-5-3-17-332-ED1 \$G-5-3-17-220-ED1 \$G-5-3-17-2381-ED1 \$G-5-3-17-2381-ED1 \$G-5-3-17-2381-ED1 \$G-5-3-17-2381-ED1 \$G-5-3-17-2381-ED1 \$G-5-3-17-2381-ED1 \$G-5-3-17-2202-ED1 \$G-5-3-17-232-ED1 \$G-5-3-19-129-CD2 \$G-5-3-19-129-CD2 \$G-5-3-19-128-CD2 \$G-5-3-19-128-CD2 \$G-5-3-19-137 \$G-5-3-19-137 \$G-5-3-19-137 \$G-5-3-19-130 \$G-5-3-19-140 \$G-5-3-19-141 \$G-5-3-19-140 \$G-5-3-19-140 \$G-5-3-19-140 \$G-5-3-19-140 \$G-5-3-19-140 \$G-5-3-20-411-ED2 \$G-5-3-20-412-ED2 \$G-5-3-20-111-ED3 \$G-5-3-20-111-ED3 \$G-5-3-20-111-ED3 \$G-5-3-20-111-ED3 \$G-5-3-20-111-ED3 \$G-5-3-20-111-ED3 \$G-5-3-20-111-ED3 \$G-5-3-20-111-ED3 \$G-5-3-20-112-ED3 \$G-5-3-20-112-ED3 \$G-5-3-20-112-ED3 \$G-5-3-20-112-ED3 \$G-5-3-20-112-ED3 \$G-5-3-20-112-ED3 \$G-5-3-20-110-ED3	SG-5-3-20-416	SG-5-3-17-223
\$G-5-3-19-133 \$G-5-3-19-138 \$G-5-3-19-142 \$G-5-3-20-451 \$G-5-3-20-452 \$G-5-3-20-451 \$G-5-3-17-232-ED1 \$G-5-3-17-233-ED1 \$G-5-3-17-233-ED1 \$G-5-3-19-129-CD2 \$G-5-3-19-128-CD2 \$G-5-3-19-128-CD2 \$G-5-3-19-128-CD2 \$G-5-3-19-136 \$G-5-3-19-130 \$G-5-3-19-140 \$G-5-3-19-130 \$G-5-3-20-411-ED2 \$G-5-3-20-412-ED2 \$G-5-3-20-111-ED3	SG-5-3-20-435	SG-5-3-17-227
SG-5-3-19-138 SG-5-3-19-142 SG-5-3-20-451 SG-5-3-20-452 SG-5-3-17-332-ED2 SG-5-3-17-332-ED2 SG-5-3-19-127 SG-5-3-19-128-CD2 SG-5-3-19-128-CD2 SG-5-3-19-128-CD2 SG-5-3-19-137 SG-5-3-19-130 SG-5-3-19-140 SG-5-3-19-140 SG-5-3-19-140 SG-5-3-19-140 SG-5-3-19-140 SG-5-3-19-140 SG-5-3-19-140 SG-5-3-19-140 SG-5-3-19-140 SG-5-3-19-140 SG-5-3-19-140 SG-5-3-19-140 SG-5-3-19-140 SG-5-3-19-140 SG-5-3-19-140 SG-5-3-19-140 SG-5-3-19-140 SG-5-3-19-140 SG-5-3-20-411-ED2 SG-5-3-20-411-ED2 SG-5-3-20-111-ED3 SG-5-3-20-111-ED3 SG-5-3-20-111-ED3 SG-5-3-20-112-ED3 SG-5-3-20-112-ED3 SG-5-3-20-112-ED3 SG-5-3-20-112-ED3 SG-5-3-20-112-ED3 SG-5-3-20-112-ED3 SG-5-3-20-112-ED3 SG-5-3-20-112-ED3 SG-5-3-20-112-ED3 SG-5-3-20-112-ED3 SG-5-3-20-112-ED3 SG-5-3-20-112-ED3 SG-5-3-20-112-ED3 SG-5-3-20-112-ED3 SG-5-3-20-112-ED3 SG-5-3-20-112-ED3 SG-5-3-20-112-ED3	S@-5-3-19-126	SG-5 <del>(3-)</del> 7-226-ED1
SG-5-3-19-142 SG-6-3-20-451 SG-5-3-20-452 SG-5-3-20-4311 SG-5-3-17-2381-ED1 SG-5-3-17-2381-ED1 SG-5-3-17-2381-ED1 SG-5-3-17-2381-ED1 SG-5-3-17-2381-ED1 SG-5-3-17-2381-ED1 SG-5-3-17-2381-ED1 SG-5-3-17-2381-ED2 SG-5-3-17-235-ED1 SG-5-3-19-127 SG-5-3-19-129-CD2 SG-5-3-19-129-CD2 SG-5-3-19-137 SG-5-3-19-137 SG-5-3-19-134 SG-5-3-19-134 SG-5-3-19-134 SG-5-3-19-134 SG-5-3-19-130 SG-5-3-19-130 SG-5-3-19-130 SG-5-3-19-130 SG-5-3-20-411-ED2 SG-5-3-20-411-ED2 SG-5-3-20-111-ED3 SG-5-3-20-111-ED3 SG-5-3-20-112-ED3 SG-5-3-20-112-ED3 SG-5-3-20-112-ED3 SG-5-3-20-112-ED3 SG-5-3-20-112-ED3 SG-5-3-20-112-ED3 SG-5-3-20-112-ED3 SG-5-3-20-210-ED3 SG-5-3-20-210-ED3	, SG-5-3-19-133	\$G-5-3-17-2204-ED3
SG-5-3-20-451 SG-5-3-20-452 SG-5-3-20-4311 SG-5-3-17-332-ED2 SG-5-3-17-332-ED2 SG-5-3-19-127 SG-5-3-19-128-CD2 SG-5-3-19-128-CD2 SG-5-3-19-137 SG-5-3-19-137 SG-5-3-19-134 SG-5-3-19-134 SG-5-3-19-134 SG-5-3-19-130 SG-5-3-19-130 SG-5-3-19-130 SG-5-3-19-130 SG-5-3-19-130 SG-5-3-20-414-ED2 SG-5-3-20-419-CD SG-5-3-19-130 SG-5-3-20-410-ED2 SG-5-3-20-410-ED2 SG-5-3-20-410-ED2 SG-5-3-20-411-ED2 SG-5-3-20-412-ED2 SG-5-3-20-411-ED2 SG-5-3-20-412-ED2 SG-5-3-20-411-ED2 SG-5-3-20-412-ED2 SG-5-3-20-111-ED3 SG-5-3-20-112-ED3 SG-5-3-20-210-ED3	∞ SG-5-3-19-138	SG-5-3-17-2203-ED3
SG-5-3-20-452 SG-5-3-20-4311 SG-5-3-17-332-ED2 SG-5-3-17-235-ED1 SG-5-3-19-127 SG-5-3-19-129-CD2 SG-5-3-19-128-CD2 SG-5-3-19-128-CD2 SG-5-3-19-137 SG-5-3-19-137 SG-5-3-19-139 SG-5-3-19-134 SG-5-3-19-134 SG-5-3-19-134 SG-5-3-19-141 SG-5-3-19-140 SG-5-3-19-140 SG-5-3-19-140 SG-5-3-19-140 SG-5-3-19-140 SG-5-3-19-140 SG-5-3-19-140 SG-5-3-19-140 SG-5-3-19-140 SG-5-3-19-140 SG-5-3-19-140 SG-5-3-19-140 SG-5-3-19-140 SG-5-3-20-414-ED2 SG-5-3-20-412-ED1 SG-5-3-20-111-ED3 SG-5-3-20-112-ED3 SG-5-3-20-112-ED3 SG-5-3-20-212-CD SG-5-3-20-213-ED3 SG-5-3-20-210-ED3	SG-5-3-19-142	SG-5-3-17-2201-ED1
SG-5-3-20-4311 SG-5-3-17-332-ED2 SG-5-3-17-235-ED1 SG-5-3-19-127 SG-5-3-19-129-CD2 SG-5-3-19-128-CD2 SG-5-3-19-128-CD2 SG-5-3-19-128-CD2 SG-5-3-19-136 SG-5-3-19-136 SG-5-3-20-414-ED2 SG-5-3-19-136 SG-5-3-20-424-CD SG-5-3-19-136 SG-5-3-20-424-CD SG-5-3-19-136 SG-5-3-20-424-CD SG-5-3-20-212-CD SG-5-3-20-3141-CD	SG-5-3-20-451	SG-5-3-17-244-ED1 🔇
SG-5-3-17-332-ED2 SG-5-3-17-331-ED2 SG-5-3-19-127 SG-5-3-19-129-CD2 SG-5-3-19-128-CD2 SG-5-3-19-112-CD2 SG-5-3-19-137 SG-5-3-19-134 SG-5-3-19-134 SG-5-3-19-134 SG-5-3-19-141 SG-5-3-19-140 SG-5-3-19-140 SG-5-3-19-140 SG-5-3-19-130 SG-5-3-19-136 SG-5-3-20-411-ED2 SG-5-3-20-413 SG-5-3-20-410-ED2 SG-5-3-20-412-ED2 SG-5-3-20-412-ED2 SG-5-3-20-412-ED1 SG-5-3-19-130 SG-5-3-19-130 SG-5-3-20-111-ED3 SG-5-3-20-111-ED3 SG-5-3-20-111-ED3 SG-5-3-20-112-ED3 SG-5-3-20-112-ED3 SG-5-3-20-112-ED3 SG-5-3-20-112-ED3 SG-5-3-20-112-ED3 SG-5-3-20-112-ED3 SG-5-3-20-112-ED3 SG-5-3-20-112-ED3 SG-5-3-20-112-ED3	SG-5-3-20-452 V	SG-5-3-17-2381-ED1
SG-5-3-17-235-ED1 SG-5-3-17-331-ED2 SG-5-3-19-127 SG-5-3-19-129-CD2 SG-5-3-19-128-CD2 SG-5-3-19-112-CD2 SG-5-3-19-137 SG-5-3-19-134 SG-5-3-19-134 SG-5-3-19-134 SG-5-3-19-141 SG-5-3-19-140 SG-5-3-19-130 SG-5-3-19-130 SG-5-3-19-136 SG-5-3-20-414-ED2 SG-5-3-20-412-ED1 SG-5-3-19-130 SG-5-3-20-424-CD SG-5-3-20-424-CD SG-5-3-20-240-CD SG-5-3-20-112-ED3 SG-5-3-20-210-ED3	SG-5-3-20-4311	SG-5-3-17-2202-ED1
SG-5-3-19-127 SG-5-3-19-129-CD2 SG-5-3-19-128-CD2 SG-5-3-19-112-CD2 SG-5-3-19-112-CD2 SG-5-3-19-137 SG-5-3-19-137 SG-5-3-19-139 SG-5-3-19-134 SG-5-3-19-134 SG-5-3-19-134 SG-5-3-19-141 SG-5-3-19-141 SG-5-3-19-140 SG-5-3-19-136 SG-5-3-20-424-CD SG-5-3-20-424-CD SG-5-3-20-424-CD SG-5-3-20-424-CD SG-5-3-20-424-CD SG-5-3-20-240-CD SG-5-3-20-240-CD SG-5-3-20-3141-CD SG-5-3-20-210-ED3 SG-5-3-20-210-ED3	SG-5-3-17-332-ED2	SG-5-3-20-411-ED2
SG-5-3-19-127 SG-5-3-19-129-CD2 SG-5-3-19-128-CD2 SG-5-3-19-112-CD2 SG-5-3-19-112-CD2 SG-5-3-19-137 SG-5-3-19-137 SG-5-3-19-139 SG-5-3-19-134 SG-5-3-19-134 SG-5-3-19-134 SG-5-3-19-141 SG-5-3-19-141 SG-5-3-19-140 SG-5-3-19-136 SG-5-3-20-424-CD SG-5-3-20-424-CD SG-5-3-20-424-CD SG-5-3-20-424-CD SG-5-3-20-424-CD SG-5-3-20-240-CD SG-5-3-20-240-CD SG-5-3-20-3141-CD SG-5-3-20-210-ED3 SG-5-3-20-210-ED3	SG-5-3-17-235-ED1	SG-5-3-17-320-ED2
\$G-5-3-19-129-CD2 \$G-5-3-19-128-CD2 \$G-5-3-19-112-CD2 \$G-5-3-19-137 \$G-5-3-19-137 \$G-5-3-19-139 \$G-5-3-19-134 \$G-5-3-17-230-ED1 \$G-5-3-19-141 \$G-5-3-19-140 \$G-5-3-19-136 \$G-5-3-20-414-ED2 \$G-5-3-20-419-CD \$G-5-3-19-130 \$G-5-3-19-136 \$G-5-3-20-411-ED1 \$G-5-3-20-111-ED3 \$G-5-3-20-111-ED3 \$G-5-3-20-112-ED3 \$G-5-3-20-112-ED3 \$G-5-3-20-212-CD \$G-5-3-20-213-ED3 \$G-5-3-20-210-ED3	SG-5-3-17-331-ED2	SG-5-3-(D-322-ED2
SG-5-3-19-137 SG-5-3-19-240 SG-5-3-19-139 SG-5-3-19-134 SG-5-3-17-230-ED1 SG-5-3-19-140 SG-5-3-19-140 SG-5-3-19-136 SG-5-3-20-424-CD SG-5-3-20-424-CD SG-5-3-20-240-CD SG-5-3-20-240-CD SG-5-3-20-240-CD SG-5-3-20-240-CD SG-5-3-20-240-CD SG-5-3-20-112-ED3 SG-5-3-20-212-CD SG-5-3-20-213-ED3 SG-5-3-20-210-ED3	SG-5-3-19-127	SG-5-3-20-413-ED2
SG-5-3-19-137 SG-5-3-19-240 SG-5-3-19-139 SG-5-3-19-134 SG-5-3-17-230-ED1 SG-5-3-19-140 SG-5-3-19-140 SG-5-3-19-136 SG-5-3-20-424-CD SG-5-3-20-424-CD SG-5-3-20-240-CD SG-5-3-20-240-CD SG-5-3-20-240-CD SG-5-3-20-240-CD SG-5-3-20-240-CD SG-5-3-20-112-ED3 SG-5-3-20-212-CD SG-5-3-20-213-ED3 SG-5-3-20-210-ED3	<b>\$G-5-3-19-129-CD2</b>	\$65-3-17-245-ED1
SG-5-3-19-137 SG-5-3-19-240 SG-5-3-19-139 SG-5-3-19-134 SG-5-3-17-230-ED1 SG-5-3-19-140 SG-5-3-19-140 SG-5-3-19-136 SG-5-3-20-424-CD SG-5-3-20-424-CD SG-5-3-20-240-CD SG-5-3-20-240-CD SG-5-3-20-240-CD SG-5-3-20-240-CD SG-5-3-20-240-CD SG-5-3-20-112-ED3 SG-5-3-20-212-CD SG-5-3-20-213-ED3 SG-5-3-20-210-ED3	SG-5-3-19-128-CD2	₿ <b>\$</b> G-5-3-20-414
SG-5-3-19-137 SG-5-3-19-240 SG-5-3-19-139 SG-5-3-19-134 SG-5-3-17-230-ED1 SG-5-3-19-140 SG-5-3-19-140 SG-5-3-19-136 SG-5-3-20-424-CD SG-5-3-20-424-CD SG-5-3-20-240-CD SG-5-3-20-240-CD SG-5-3-20-240-CD SG-5-3-20-240-CD SG-5-3-20-240-CD SG-5-3-20-112-ED3 SG-5-3-20-212-CD SG-5-3-20-213-ED3 SG-5-3-20-210-ED3	SG-5-3-19-112-CD2	SG-5-3-20-415
SG-5-3-19-137 SG-5-3-19-240 SG-5-3-19-139 SG-5-3-19-134 SG-5-3-17-230-ED1 SG-5-3-19-140 SG-5-3-19-140 SG-5-3-19-136 SG-5-3-20-424-CD SG-5-3-20-424-CD SG-5-3-20-240-CD SG-5-3-20-240-CD SG-5-3-20-240-CD SG-5-3-20-240-CD SG-5-3-20-240-CD SG-5-3-20-112-ED3 SG-5-3-20-212-CD SG-5-3-20-213-ED3 SG-5-3-20-210-ED3	SG-5-3-17-236-EQ1	SG-5-3-20-413
SG-5-3-19-139 SG-5-3-17-233-ED1 SG-5-3-19-134 SG-5-3-19-141 SG-5-3-19-140 SG-5-3-19-136 SG-5-3-20-424-CD SG-5-3-20-240-CD SG-5-3-20-240-CD SG-5-3-20-212-CD SG-5-3-20-213-ED3 SG-5-3-20-3141-CD	SG-5-3-19-137	SG-5-3-20-410-ED2
SG-5-3-17-233-ED1 SG-5-3-19-134 SG-5-3-17-230-ED1 SG-5-3-19-140 SG-5-3-19-130 SG-5-3-19-136 SG-5-3-20-424-CD SG-5-3-20-240-CD SG-5-3-20-240-CD SG-5-3-20-240-CD SG-5-3-20-240-CD SG-5-3-20-112-ED3 SG-5-3-20-112-ED3 SG-5-3-20-212-CD SG-5-3-20-213-ED3 SG-5-3-20-210-ED3	SG-5-3-19-240	SG-5-3-20-143-ED2
SG-5-3-19-134 SG-5-3-17-230-ED1 SG-5-3-19-141 SG-5-3-19-140 SG-5-3-19-130 SG-5-3-19-136 SG-5-3-20-424-CD SG-5-3-20-240-CD SG-5-3-20-240-CD SG-5-3-20-212-CD SG-5-3-20-213-ED3 SG-5-3-20-210-ED3	SG-5-3-19-139	SG-5-3-20-412-ED2
\$G-5-3-17-230-ED1 \$G-5-3-19-141 \$G-5-3-19-140 \$G-5-3-19-130 \$G-5-3-19-136 \$G-5-3-20-424-CD \$G-5-3-20-240-CD \$G-5-3-20-212-CD \$G-5-3-20-212-CD \$G-5-3-20-213-ED3 \$G-5-3-20-210-ED3		
SG-5-3-19-141 SG-5-3-19-140 SG-5-3-19-130 SG-5-3-19-136 SG-5-3-20-424-CD SG-5-3-20-240-CD SG-5-3-20-240-CD SG-5-3-20-212-CD SG-5-3-20-213-ED3 SG-5-3-20-213-ED3 SG-5-3-20-213-ED3 SG-5-3-20-213-ED3 SG-5-3-20-210-ED3	\SG-5-3-19-134	SG-5-3-20-419-CD
SG-5-3-19-140 SG-5-3-19-130 SG-5-3-19-136 SG-5-3-20-424-CD SG-5-3-20-240-CD SG-5-3-20-240-CD SG-5-3-20-112-ED3 SG-5-3-20-112-ED3 SG-5-3-20-212-CD SG-5-3-20-213-ED3 SG-5-3-20-210-ED3	Ϋ́, Ψ(/).>`	\$G-5-3-20-422-CD
SG-5-3-19-130 SG-5-3-19-136 SG-5-3-20-424-CD SG-5-3-20-240-CD SG-5-3-20-212-CD SG-5-3-20-212-CD SG-5-3-20-213-ED3 SG-5-3-20-3141-CD SG-5-3-20-210-ED3	SG-5-3-19-141	© 5-5-3-17-2461-ED1
SG-5-3-19-136 SG-5-3-20-424-CD SG-5-3-20-240-CD SG-5-3-20-212-ED3 SG-5-3-20-212-CD SG-5-3-20-213-ED3 SG-5-3-20-210-ED3	SG-5-3-19-140	SG-5-3-20-141-ED2
SG-5-3-20-424-CD SG-5-3-20-240-CD SG-5-3-20-240-CD SG-5-3-20-113-ED3 SG-5-3-20-112-ED3 SG-5-3-20-212-CD SG-5-3-20-213-ED3 SG-5-3-20-210-ED3	SG-5-3-19-130	′  SG-5-3-20-111 <b>-</b> ED3 ຼ
SG-5-3-20-240-CD SG-5-3-20-212-ED3 SG-5-3-20-212-CD SG-5-3-20-213-ED3 SG-5-3-20-210-ED3	· · · · · · · · · · · · · · · · · · ·	
SG-5-3-17-232-ED1 SG-5-3-20-124-ED3 SG-5-3-20-212-CD SG-5-3-20-213-ED3 SG-5-3-20-3141-CD SG-5-3-20-210-ED3		
SG-5-3-20-212-CD SG-5-3-20-213-ED3 SG-5-3-20-3141-CD SG-5-3-20-210-ED3	- 1	_ //
SG-5-3-20-210-ED3		
		ft D
SG-5-3-20-310-CD   SG-3-20-120-CD		(a) (l)
	<b>SG-5-3-20-310-CD</b>	SG45-3-20-120-CD

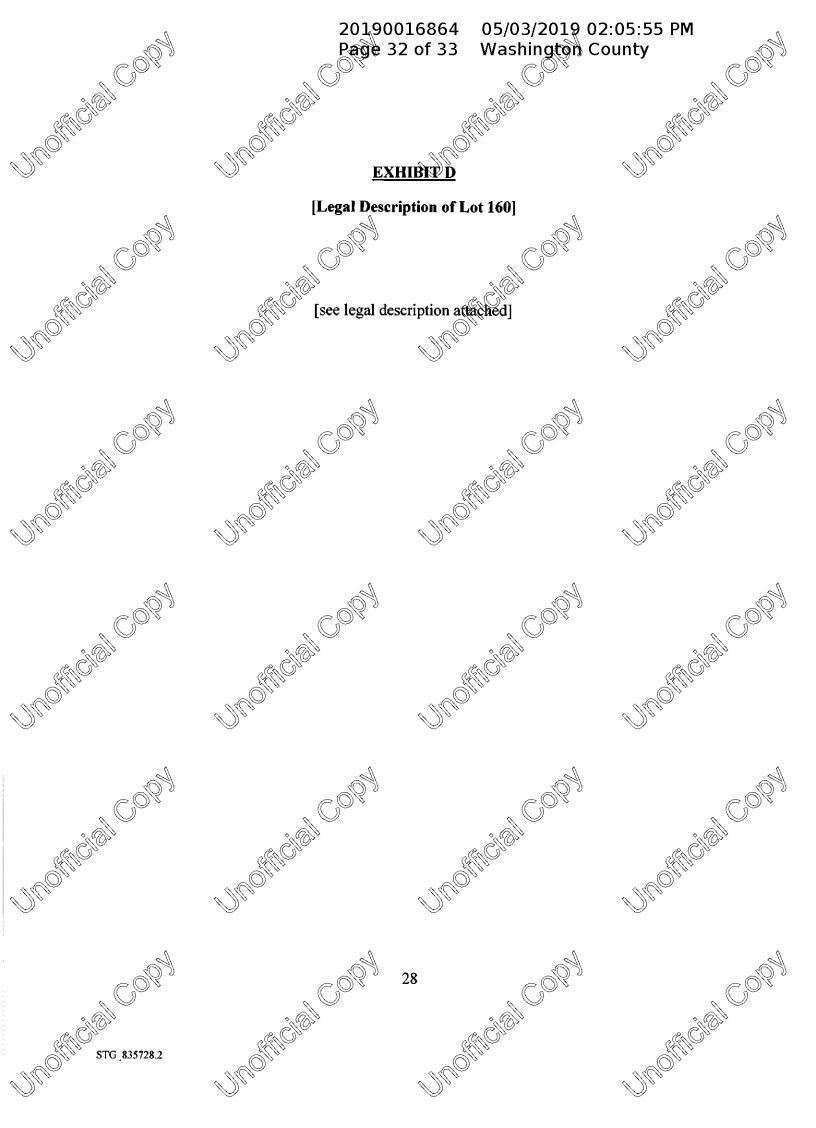
\$G-5-3-20-211-ED3 ŠG-5-3-20-130-ED3 SG-5-3-20-423 SG-5-3-17-247-ED1 SG-5-3-20-438 SG-5-3-20-432 SG-5-3-20-420 SG-5-3-29-421 SG-5-3-20-433 \$**G**-5-3-20-440 SG-5-3-20-418 SG-5-3-17-234-ED1 SG-5-3-20-441 SG-5-3-20-417 SG-5-3-20-442. SG-5-3-20-450 CD2 SG-5-3-√9-//11-CD2 SG-5-3-19-1102-CD2 \$G-\$-3-19-120-CD2 \$G-5-3-19-131-CD2 SG-5-3-19-132-CD2 SG-5-3-19-121-CD2 SG-5-3-17-231-ED1 SG-5-3-19-124 SG-5-3-20-448 SG-5-3-2<del>0</del>-445 SG-5-3-20-446 SG-5-3-20-447 \$G-5-3-20-4410 \$Ğ-5-3-20-443 SG-5-3-20-444 SG-5-3-20-4411 SG-5-3-20-449 SG-5-3-17-321-ED1 SG-5-3-20-43® SG-5-3-20-439 SG-5-3-20-4392 SG-5-3-19-122 \$G-5-3-19-123 SG-5-3-19-125 SG-5-3-20-434 SG-5-3-20-430 SG-5-3-20-437 SG-5-3-20-436

20016864 Page 28 of 33 05/03/2019 02:05:55 PM Washington County Molting Colon [Legal Description of Lot No. 20] [see legal description attached] 26









201,90016864 05/03/2019 02:05:55 PM Page 33 of 33 Washington County DESCRIPTION OF 22.000 ACREPARCEL FOR PROPOSED LOT 160 FORT PIERCE BUSINESS PARK Serial I.D. No.: SG-5-3-20-212-CD Beginning at a point North 88°45'10" West 1021.98 feet along the Center Section Line and South 1º 10'52" West 33.00 feet from the East 1/4 Corner of Section 20, Township 43 South, Range 15 West, Sait Lake Base and Meridian and running thence South 88°45'10" East 911.04 feet to the point of a 45.00 foot radius curve to the right; thence Southeasterly through a central angle of 89°56'02" and along the arc of said curve 70.63 feet to a point of tangency thence South 1°10'52. West 650.28 feet to the point of a 1966.10 foot radius curve to the left. thence Southeasterly through a central angle of 8°54'45" and along the arc of said curve 305.84 feet; thence North 88°49'08" West 979.72 feet; thence North 1°10'52" East 1000.93 feet to the point of beginning. Containing 22,000 acres SUBJECT TO: a 15.00 foot wide public utilities and drainage easement along the East and North Boundary lines and 10,00 foot wide public utilities and drainage easement along the West Boundary By L. Ried Pope, PE PLS