When Recorded Return To: City of St. George City Recorder's Office 175 East 200 North St. George, UT 84770 DOC # 20190043124

Ordinance Page 1 of 17
Russell Shirts Washington County Recorder
10/17/2019 03:54:00 PM Fee \$ 0.00

ORDINANCE NO. 2019-09-006

Tax ID: SG-AUB-1-42 thru 50, SG-AUB-1-55 thru 59, SG-AUB-1-61 thru 69, SG-5-3-31-433-SLL

VACATING PORTIONS OF MUNICIPAL UTILITY EASEMENTS EVIDENCE BY THE AUBURN HILLS
PHASE 1 SUBDIVISION AS ON FILE IN THE WASHINGTON COUNTY RECORDER'S OFFICE
LOCATED IN ST. GEORGE, WASHINGTON COUNTY JUTAH

(Auburn Hills)

WHEREAS, a petition was received by this Council requesting it to vacate portions of existing municipal utility easements belonging to the City of St. George, located in the Auburn Hills Phase 1 Subdivision to conform the easements to City Ordinance for zoning in the Traditional Neighborhood Zone (TNZ) by reducing the 10.00 MUE to a 5.00 foot MUE in certain locations, and as more particularly described and shown in Exhibits A and B; and

WHEREAS, City staff and the Joint Utility Committee have approved the easement vacation; and

WHEREAS, it appears that it will not be demmental to the general public interest, and that there is good cause for vacating the portions of the municipal utility easements as described in Exhibit A and shown in Exhibit B:

NOW, THEREFORE, BE IT RESOLVED by the St. George City Council:

That the portions of the municipal utility easements as shown on the Auburn Hills Phase 1 Subdivision are hereby vacated only to the extent described in Exhibit A and shown in Exhibit B, which are incorporated herein hereby reducing the 10.00 foot municipal utility easement to a 5.00 foot municipal utility easement. The vacation of the portions of the easements described herein is hereby approved by the St. George City Council. This Ordinance is effective immediately upon the date executed below, and upon posting and recording in the manner required by law.

CITY OF ST. GEORGE

Jonatham T. Pike, Mayor

ALLESI:

Christina Fernandez, City Recorder

OTAH TOTAH



Bush and Gudgell, Inc.

Engineers • Planners • Surveyors
St. George, Utah
www.bushandgudgell.com

EXHIBIT "A"

VACATING A PORTION OF A MUNICIPAL UTILITY EASEMENT ON EQTS 42-45 AUBURN HILLS PHASE 1

BEGINNING AT A POINT THAT LIES SOUTH 03°49'24" WEST ALONG THE COMMON LINE OF LOTS 44 AND 45 5.00 FEET FROM THE NORTHWEST CORNER OF SAID LOT 45, AUBURN HILLS PHASE 1, WASHINGTON COUNTY RECORDS, STATE OF UTAH AND RUNNING THENCE SOUTH 86 10/36" EAST 30.00 FEET; THENCE SOUTHEASTERLY ALONG A 5.00 FOOT RADIUS CURVE TO THE RIGHT, (LONG CHORD BEARS SOUTH 41°10'36" EAST A DISTANCE OF 7.07 FEET, CENTER POINT LIES SOUTH 03°49'24" WEST), THROUGH A CENTRAL ANGLE OF 90°00'00" A DISTANCE OF 7.83 FEET; THENCE SOUTH 03°49'24" WEST 5.00 FEET; THENCE NORTHWESTERLY ALONG A 5.00 FOOT RADIUS NON-TANGENT CURVE TO THE LEFT, (LONG CHORD BEARS NORTH 41°10'36" WEST A DISTANCE OF 7.07 FEET, CENTER POINT LIES NORTH &6010'36" WEST), THROUGH A CENTRAL ANGLE OF 90000'00" A DISTANCE OF 7.85 FEET: THECNE NORTH 86°10'36" WEST 80.00 FEET: THENCE NORTHWESTERLY ALONG A 190.00 FOOT RADIUS CURVE TO THE RIGHT, (LONG CHORD BEARS NORTH 78°32'53" WEST A DISTANCE OF 50.45 FEET, CENTER POINT LIES NORTH 03°49'24" EAST), THROUGH A CENTRAL ANGLE OF 15°15'27" A DISTANCE OF 50.60 FEET; THENCE NORTH 03°49'24" EAST 5.19 FEET; THENCE SOUTHEASTERLY ALONG A 185.00 FOOT RADIUS NONTANGENT CURVE TO THE LERT LONG CHORD BEARS SOUTH 78°20'12" WEST A DISTANCE OF 50.47 FEET, CENTER POINT CLES NORTH 19°30'13" EAST), THROUGH A CENTRAL ANGLE OF 30'40'49" A DISTANCE OF 50.63 FRET; THENCE SOUTH 86°10'36 EAST 50.00 FEET TO THE POINT OF BEGINNING.

VACATING A PORTION OF A MUNICIPAL UTILITY EASEMENT ON LOTS 46-50 AUBURN HILLS PHASE 3

BEGINNING AT A POINT THAT LIES SOUTH 86°10'36" EAST ALONG THE COMMON LINE OF LOTS 46 AND 47 5.00 FEET FROM THE SOUTHWEST CORNER OF SAID LOT 46, AUBURN HILLS PHASE 1, WASHINGTON COUNTY RECORDS, STATE OF UTAH, AND RUNNING THENCE NORTH 03°49'24" EAST 36.67 FEET; THENCE NORTH 48°49'24" EAST A DISTANCE OF 7.07 FEET, CENTER POINT LIES SOUTH 86°10'36" EASTY, THROUGH A CENTRAL ANGLE OF 90°00'00" A DISTANCE OF 7.85 FEET; THENCE SOUTH 03°49'24" WEST 196.00 FEET; THENCE SOUTH EASTERLY ALONG A 110.00 FOOT RADIUS CURVE TO THE LEFT, (LONG CHORD BEARS SOUTH 00°29'25" EAST A DISTANCE OF 16.55 FEET, CENTER POINT LIES SOUTH 86°10'36" EAST), THROUGH A CENTRAL ANGLE OF 08°37'37" A DISTANCE OF 16.56 FEET; THENCE NORTH 86°10'36" WEST 5.05 FEET; THENCE NORTHWESTERLY ALONG A 115.00 FOOT RADIUS NON-TANGENT CURVE TO THE RIGHT, (LONG CHORD BEARS NORTH 00°18'05" WEST A DISTANCE OF 16.54 FEET, CENTER POINT LIES NORTH 85°34'27" EAST), THROUGH A CENTRAL ANGLE OF 08°14'57" A DISTANCE OF 16.56 FEET; THENCE NORTH 03°49'24" EAST 154.33 FEET TO THE POINT OF BEGINNING.

VACATING A PORTION OF A MUNICIPAL UTILITY EASEMENT ON LOT 55 AUBURN HILLS PHASE 1

BEGINNING AT A POINT THAT LIES NORTH 03°49'24" EAST ALONG THE EAST LINE OF LOT 55 5.00 FEET AND NORTH 86°10'36" WEST 5.00 FEET FROM THE SOUTHEAST CORNER OF SAID LOT 55, AUBURN HILLS PHASE 1, WASHINGTON COUNTY RECORDS, STATE OF UTAH, AND RUNNING THENCE NORTH 86°10'36" WEST 5.00 FEET; NORTH 03°49'24" EAST 33.33 FEET; THENCE SOUTH 66°0'36" EAST 5.00 FEET; THENCE SOUTH 03°49'24" WEST 33.33 FEET TO THE POINT OF BEGINNING.

Page 1 of 3



Bush and Gudgell, Inc.

Engineers Planners • Surveyors
St. George, Utah
www.bushandgudgell.com

VACATING A PORTION OF A MUNICIPAL UTILITY EASEMENT ON LOTS 56-57 AUBURN HILLS PHASE 1

BEGINNING AT A POINT THAT LIES NORTH 03°49'24" EAST ALONG THE EAST LINE OF LOT 56 7.50 FEET AND NORTH 86°10'36" WEST 5.00 FEET FROM THE SOUTHEAST CORNER OF SAID LOT 56, AUBURN HILLS PHASE 1. WASHINGTON COUNTY RECORDS, STATE OF UTAH, AND RUNNING THENCE NORTH 86°10'36" WEST 5.00 FEET; NORTH 03°49'24" EAST 68.33 FEET; THENCE SOUTH 86°10'36" EAST 5.00 FEET THENCE SOUTH 03°49'24" WEST 68.33 FEET TO THE POINT OF BEGINNING.

VACATING A PORTION OF A MUNICIPAL UTILITY EASEMENT ON LOTS 58-59 AUBURN HILLS PHASE 1

BEGINNING AT A POINT THAT LIES NORTH 03°49'24" EAST ALONG THE EAST LINE OF LOT 58 7.50 FEET AND NORTH 86°10'36" WEST 5.00 FEET FROM THE SOUTHEAST CORNER OF SAID LOT 58, AUBURN HILLS PHASE 1, WASHINGTON COUNTY RECORDS STATE OF UTAH, AND RUNNING THENCE NORTH 86°10'36" WEST 5.00 FEET; THENCE NORTH 93°49'24" EAST 75.83 FEET THENCE SOUTHEASTERLY ALONG 5.00 FOOT RADIUS NON-TANGENT CURVE TO THE RIGHT, (LONG CHORD BEARS SOUTH 41°10'36" EAST A DISTANCE OF 7.07 FEET, CENTER POINT LIES SOUTH 03°49'24" WEST), THROUGH A CENTRAL ANGLE OF 90°00'00" A DISTANCE OF 7.85 FEET, THENCE SOUTH 03°49'24" WEST 70.83 FEET TO THE POINT OF BEGINNING.

VACATING A PORTION OF A MUNICIPAL UTILITY EASEMENT ON LOTS 61-63 AUBURN HILLS PHASE 1

FEET AND NORTH 03°49'24" EAST 5.00 FEET FROM THE SOUTHWEST CORNER OF SAID LOT 63, AUBURN HILLS PHASE 1. WASHINGTON COUNTY RECORDS, STATE OF UTAH, AND RUNNING THENCE NORTH 03°49'24" EAST 5.00 FEET; THENCE SOUTH 86°10'36" EAST 42.45 FEET; THENCE SOUTHEASTERLY ALONG A 790.00 FOOT RADIUS CURVE TO THE RIGHT, (LONG CHORD BEARS SOUTH 82°42'58" EAST A DISTANCE OF 95.37 FEET, CENTER POINT LIES SOUTH 03°49'24" WEST), THROUGH A CENTRAL ANGLE OF 06°55'16" A DISTANCE OF 95.43 FEET; THENCE SOUTH 13°38'48" WEST 5.01 FEET) THENCE NORTHWESTERLY ALONG A 785.00 FOOT RADIUS NON-TANGENT CURVE TO THE LEFT, (LONG CHORD BEARS NORTH 82°43'32" WEST A DISTANCE OF 94.52 FEET, CENTER POINT LIES SOUTH 10°43'33" WEST), THROUGH A CENTRAL ANGLE OF 06°54'10" A DISTANCE OF 94.57 FEET; THENCE NORTH 86°10'36" WEST 42.45 FEET TO THE POINT OF BEGINNING.

VACATING A PORTION OF A MUNICIPAL UTILITY EASEMENT ON LOTS 64-65 AUBURN HILLS PHASE 1

BEGINNING AT A POINT THAT LIES SOUTH 86°10'36" EAST ALONG THE SOUTH LINE OF COT 65 7.50 FEET AND NORTH 03°49'24" EAST 5.00 FEET FROM THE SOUTHWEST CORNER OF SAID LOT 65, AUBURN HILLS PHASE 1, WASHINGTON COUNTY RECORDS, STATE OF UTAH, AND RUNNING THENCE NORTH 03°49'24" EAST 5.00 FEET; THENCE SOUTH 86°10'36" EAST 85.00 FEET; THENCE SOUTH 03°49'24" WEST 5.00 FEET; THENCE NORTH 86°10'36" WEST 85.00 FEET TO THE POINT OF BEGINNING.

Page 2 of 3



Bush and Gudgell, Inc.

Engineers Planners Surveyors
St. George, Utah
www.bushandgudgell.com

VACATING A PORTION OF A MUNICIPAL UTILITY EASEMENT ON LOTS 66-68 AUBURN HILLS PHASE 1

FEGINNING AT A POINT THAT LIES SOUTH 86°10'36" EAST ALONG THE SOUTH LINE OF LOT 68 5.00 FEET AND NORTH 03°49'24" EAST 5.00 FEET FROM THE SOUTHWEST CORNER OF SAID LOT 68, AUBURN HILLS PHASE 1, WASHINGTON COUNTY RECORDS, STATE OF UTAH, AND RUNNING THENCE NORTH 03°49'24" EAST 5.00 FEET; THENCE SOUTH 86°10'36" EAST 144.10 FEET; THENCE SOUTH 03°49'24" WEST 5.00 FEET; THENCE NORTH 86°10'36" WEST 144.10 FEET TO THE POINT OF BEGINNING.

<u>VACATING A PORTION OF A MUNICIPAL UTILITY EASEMENT ON</u> LOT 69 AUBURN HILLS PHASE 1

BEGINNING AT A POINT THAT LIES NORTH 03°49'24" EAST ALONG THE WEST LINE OF LOT 69 5.00 FEET FROM THE SOUTHWEST CORNER OF SAID LOT 69, AUBURN HILLS PHASE 1, WASHINGTON COUNTY RECORDS, STATE OF UTAH, AND RUNNING THENCE NORTH 03°49'24" EAST ALONG SAID WEST LINE 5.00 FEET; THENCE SOUTH 86°10'36" EAST 90.00 FEET; THENCE SOUTH 03°49'24" WEST 5.00 FEET; THENCE NORTH 86°10'36" WEST 90.00 FEET TO THE POINT OF BEGINNING.

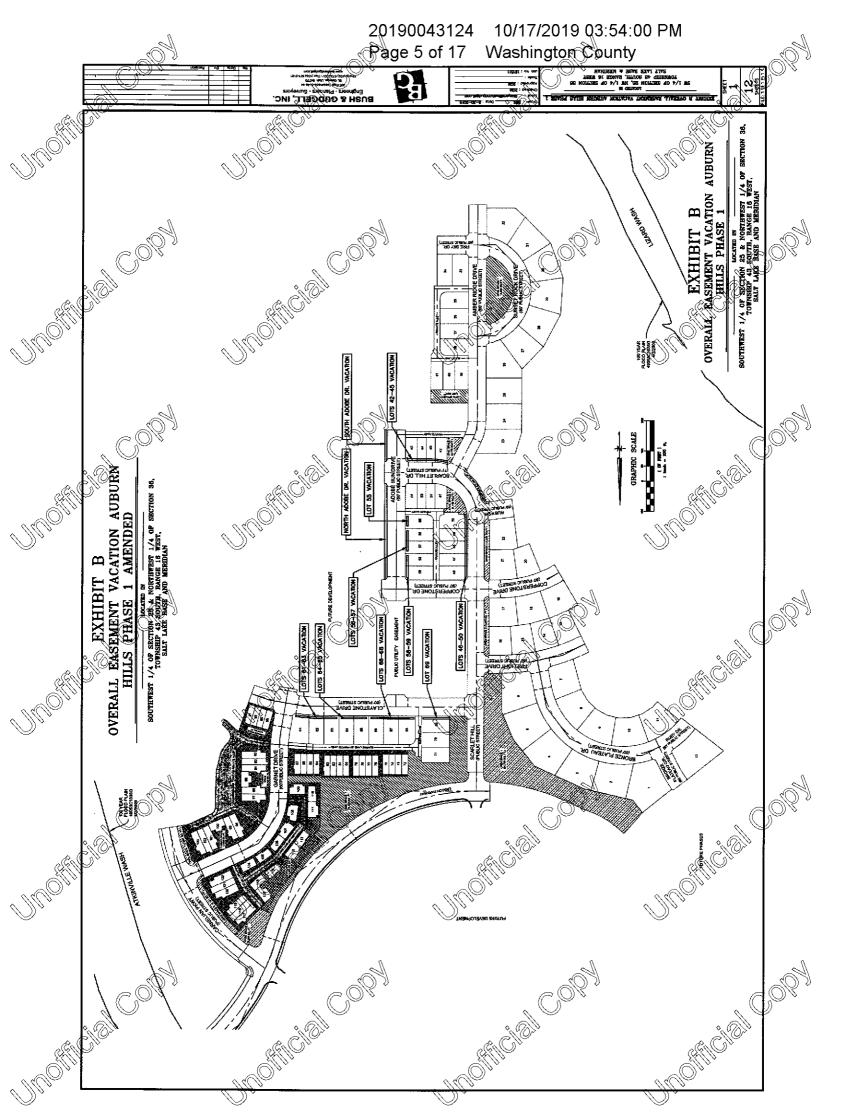
VACATING A PORTION OF A MUNICIPAL UTILITY EASEMENT NORTH ADOBE DRIVE AUBURN HILLS PHASE 1

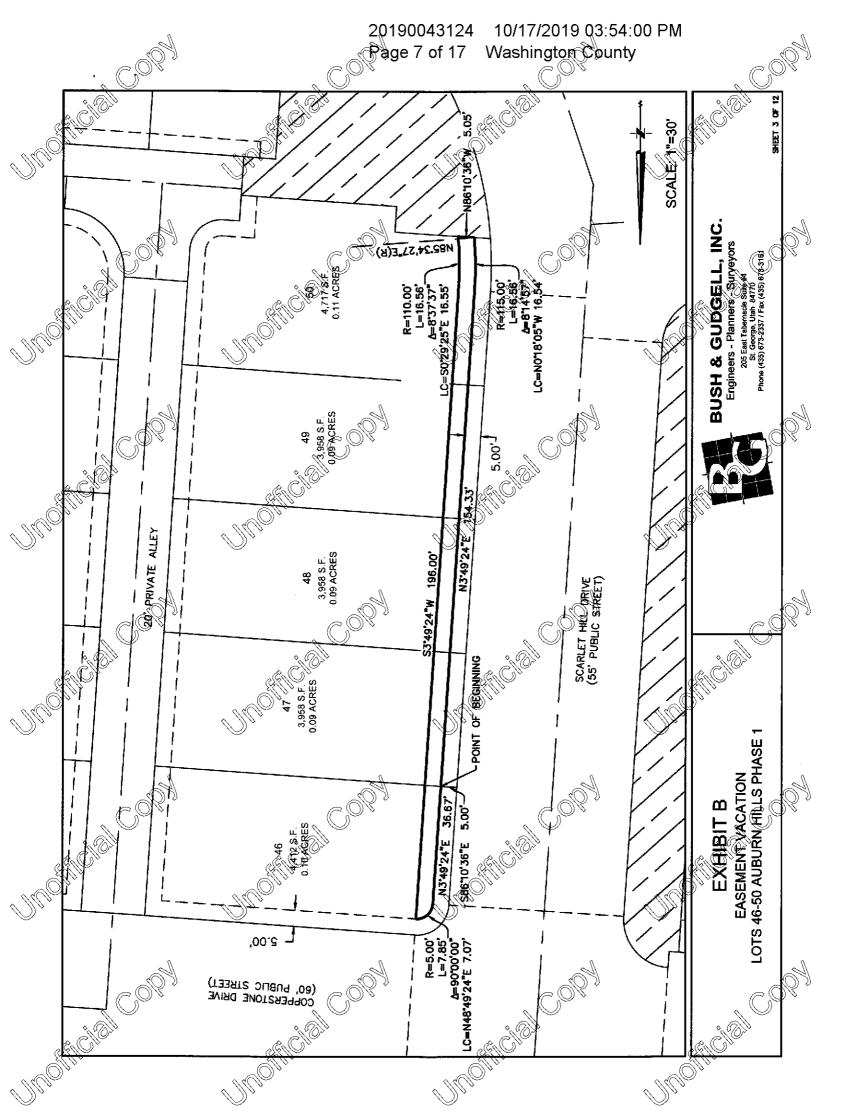
BEGINNING AT A POINT THAT LIES SOUTH 86°10'36" EAST ALONG THE CENTERLINE OF SCARLET HILL DRIVE 40.00 FEET TO THE EAST BOUNDARY LINE OF AUBURN HILLS PHASE 1, WASHINGTON COUNTY RECORDS, STATE OF UTAH, AND NORTH 03°49'24" EAST ALONG SAID EAST LINE 35.50 FEET, FROM THE CENTERLINE STREET MONUMENT LOCATED AT THE INTERSECTION OF SCARLET HILD DRIVE AND ADOBE SUN DRIVE, AND RUNNING THENCE NORTHWESTERLY ALONG A 10.00 POOT RADIUS CURVE TO THE RIGHT, (LONG CHORD BEARS NORTH) 1°10'36" WEST A DISTANCE OF 5.18 FEET, CENTER POINT LIES NORTH 03°49'24" WEST), THROUGH A CENTRAL ANGLE OF 30°60'06" A DISTANCE OF 5.24 FEET, THENCE NORTH 03°49'24" EAST 318.32 FEET; THENCE NORTHEASTERLY ALONG A 10.00 FOOT RADIUS CURVE TO THE RIGHT, (LONG CHORD BEARS NORTH 78°48' OF EAST A DISTANCE OF 5.18 FEET, CENTER POINT LIES SOUTH 26°11'25" EAST), THROUGH A CENTRAL ANGLE OF 29°59'24" A DISTANCE OF 5.24 FEET; THENCE SOUTH 03°49'24" WEST 321.00 FEET TO THE POINT OF BEGINNING.

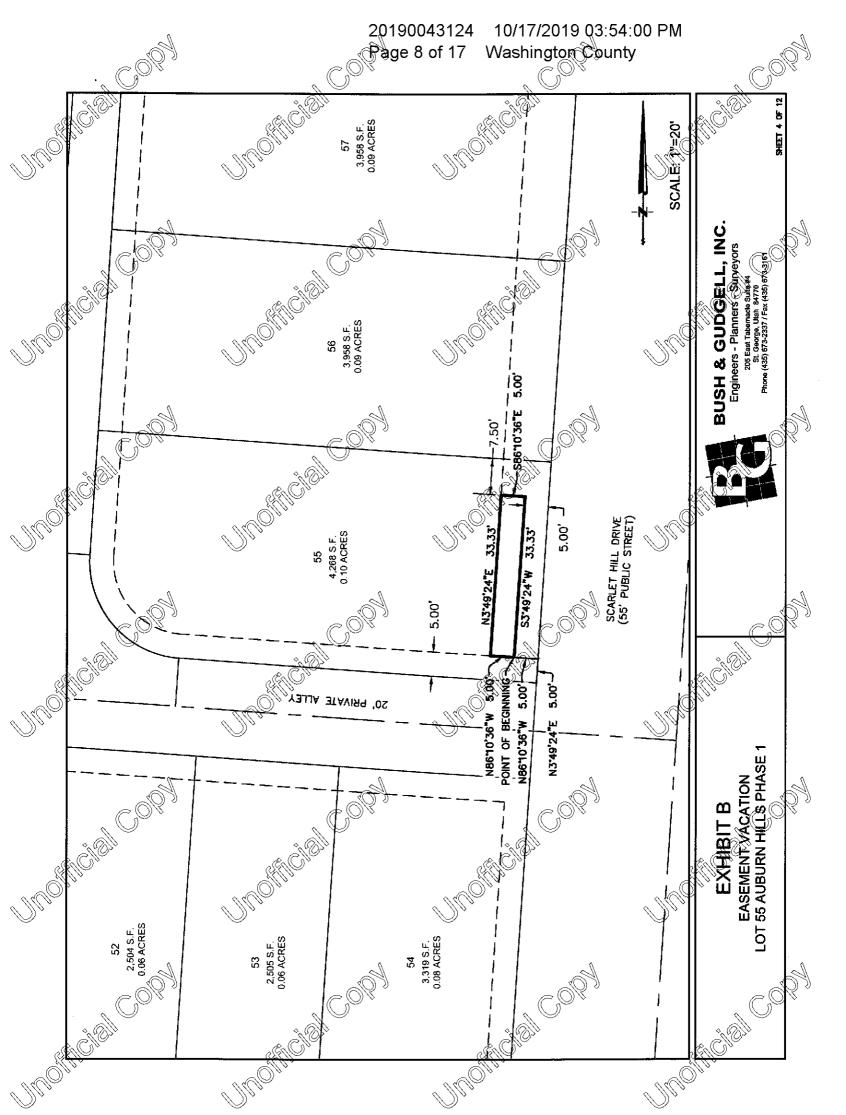
VACATING A PORTION OF A MUNICIPAL UTILITY EASEMENT SOUTH ADOBE DRIVE AUBURN HILLS PHASE 1

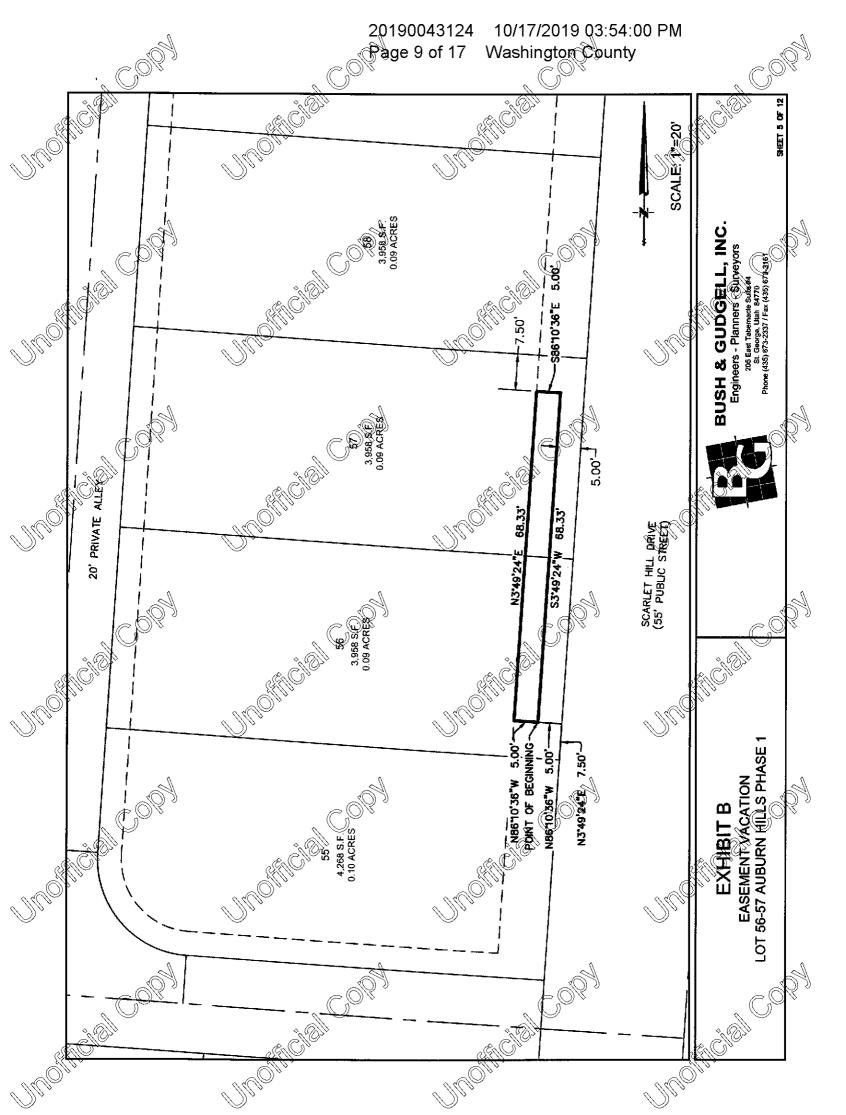
BEGINNING AT A POINT THAT LIES SOUTH 86°10'36" EAST ALONG THE CENTERLINE OF SCARLET HILL DRIVE 40.00 FEET TO THE EAST BOUNDARY LINE OF AUBURN HILLS PHASE 1, WASHINGTON COUNTY RECORDS, STATE OF UTAH, AND SOUTH 03°49'24" WEST ALONG SAID EAST LINE 35.50 FEET, FROM THE CENTERDINE STREET MONUMENT LOCATED AT THE INTERSECTION OF SAID SCARLET HILL DRIVE AND ADOBE SUN DRIVE, AND RUNNING THENCE SOUTH 03°49'24" WEST 105.85 FEET; THENCE NORTH 86°10'36" WEST 5.00 FEET, THENCE NORTH 86°10'36" WEST 5.00 FEET, THENCE NORTH 86°10'36" WEST 5.00 FOOT RADIUS CURVE TO THE RIGHT, CONG CHORD BEARS NORTH 88°49'24" EAST A DISTANCE OF 5.18 FEET, CENTER POINT LIES SOUTH 26°10'36" EAST), THROUGH A CENTRAL ANGLE OF 30°00'00" A DISTANCE OF 5.24 FEET TO THE POINT OF BEGINNING.

Page 3 of

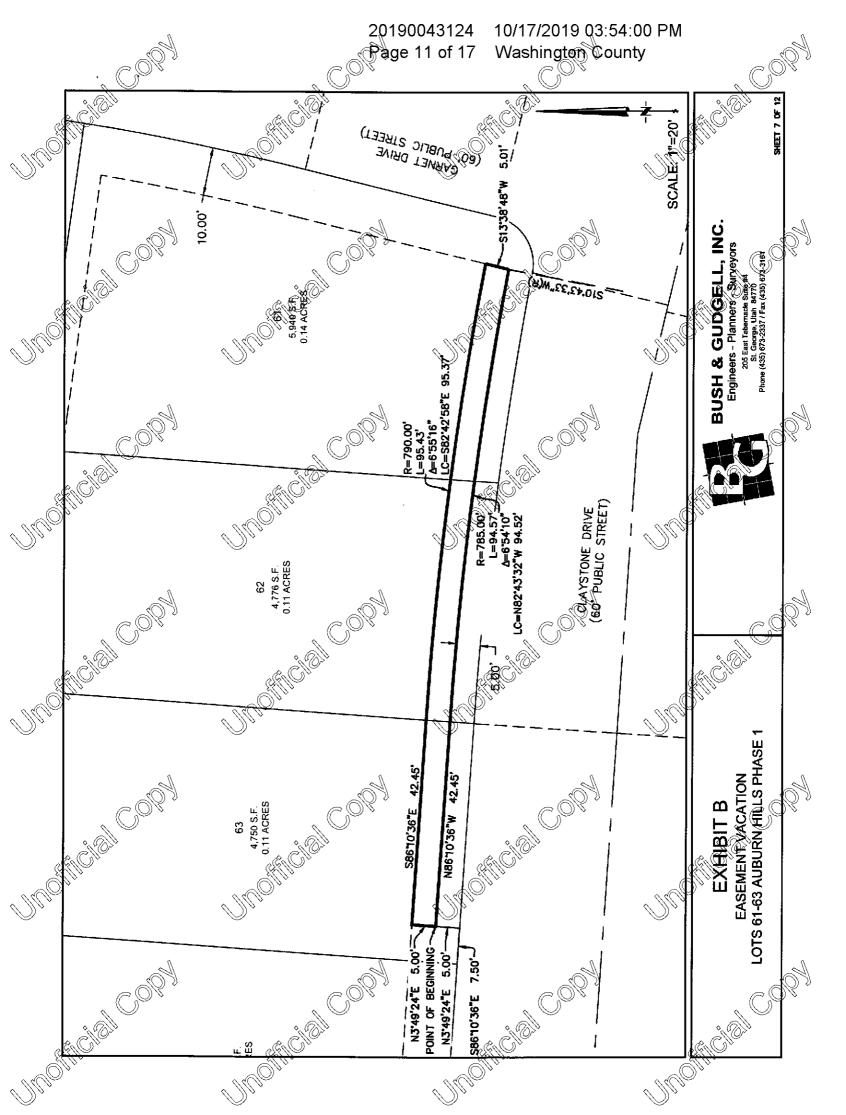


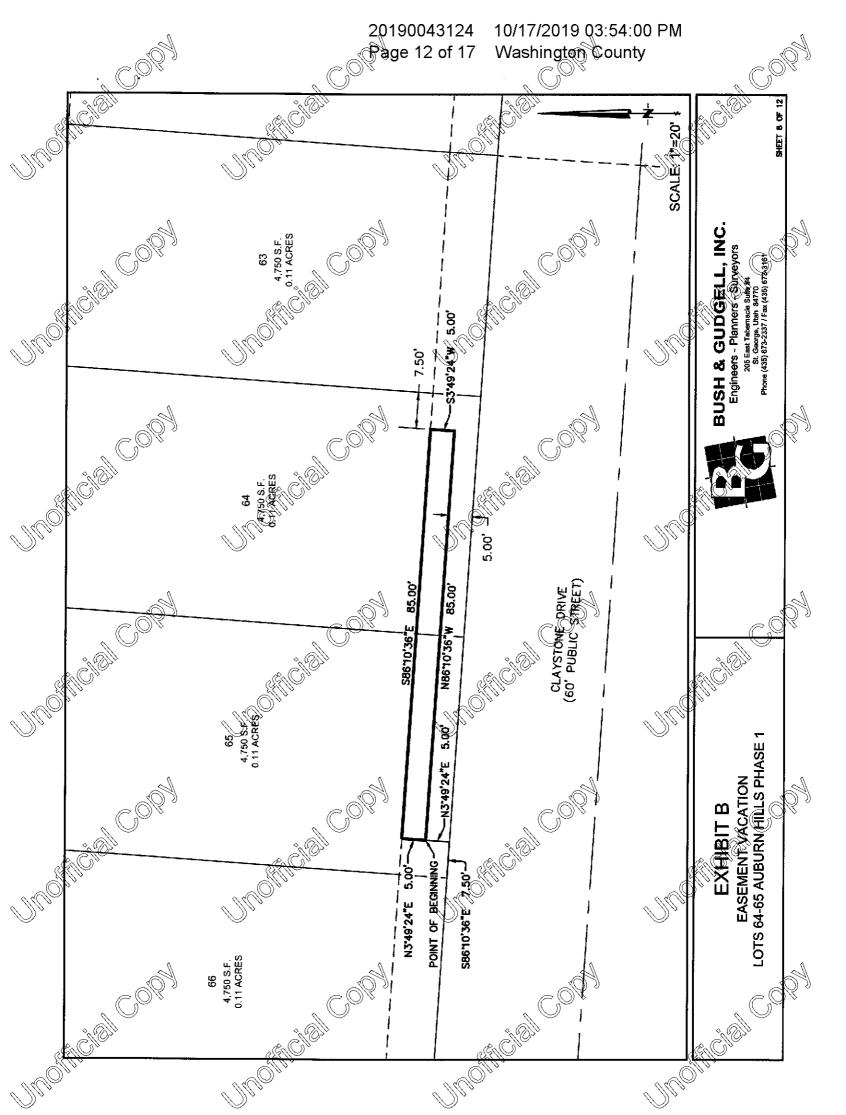


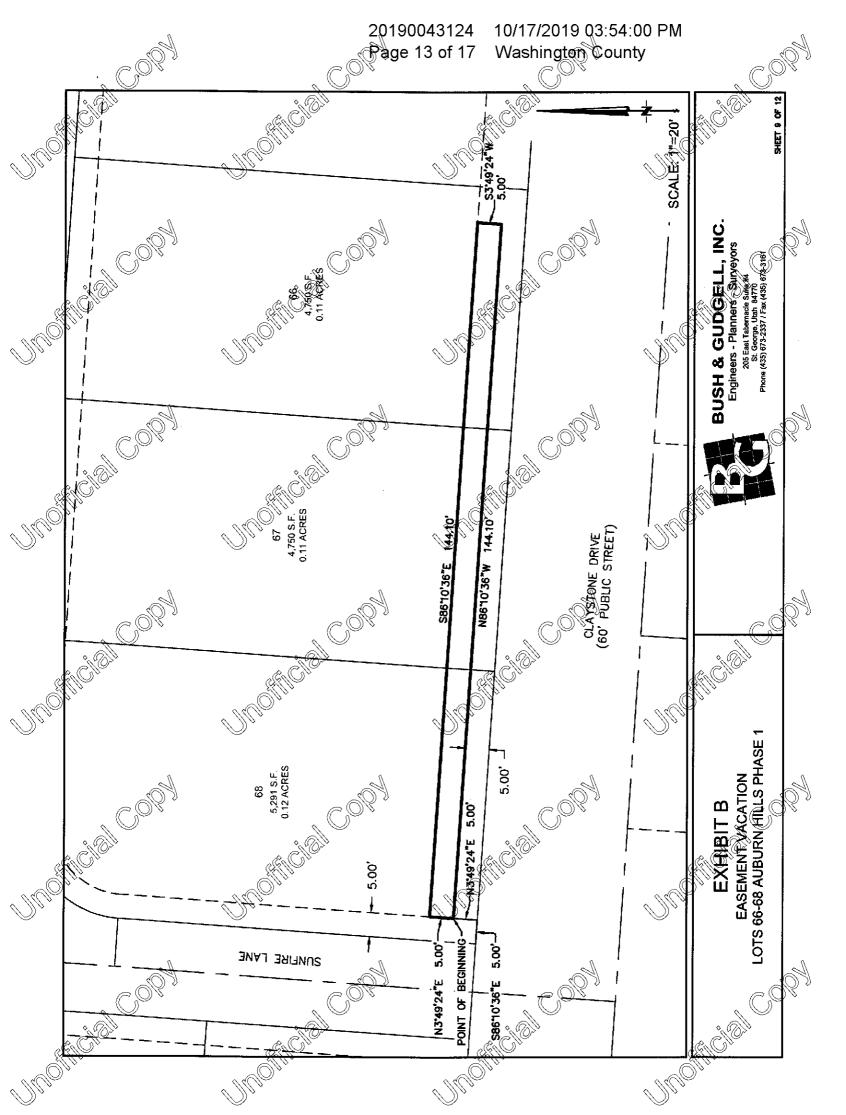


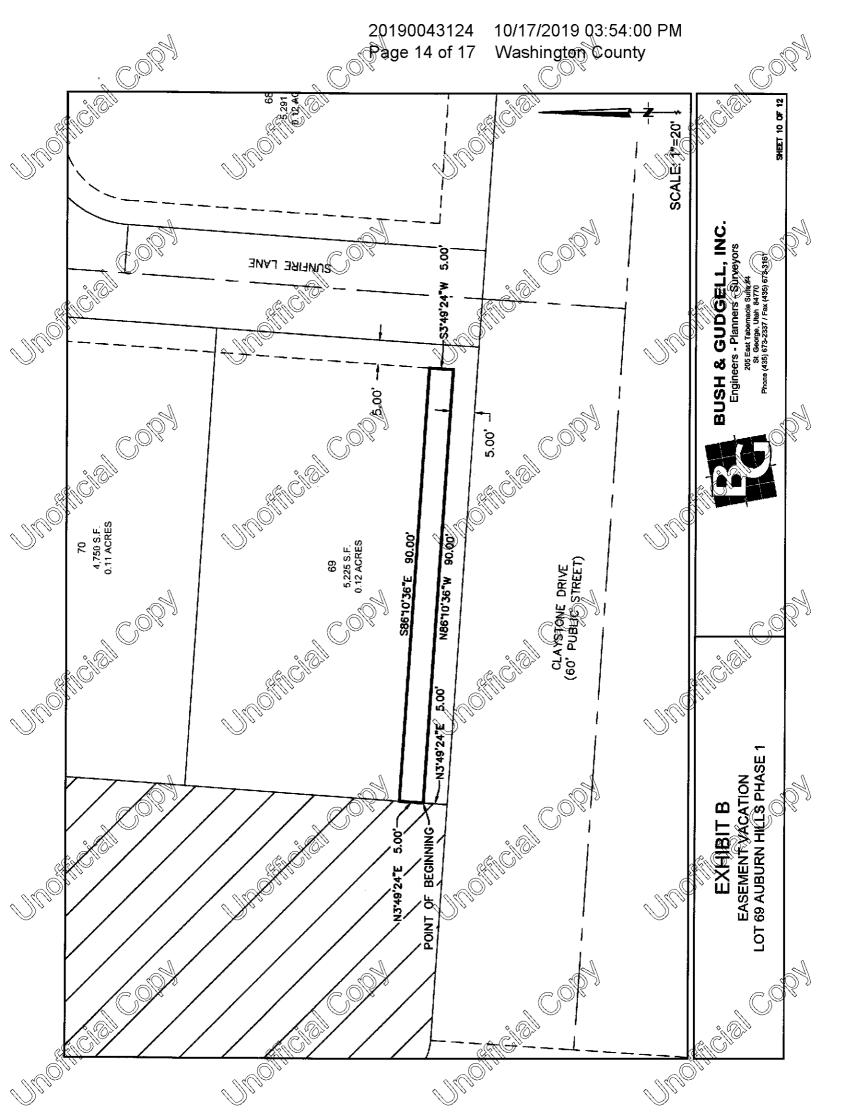


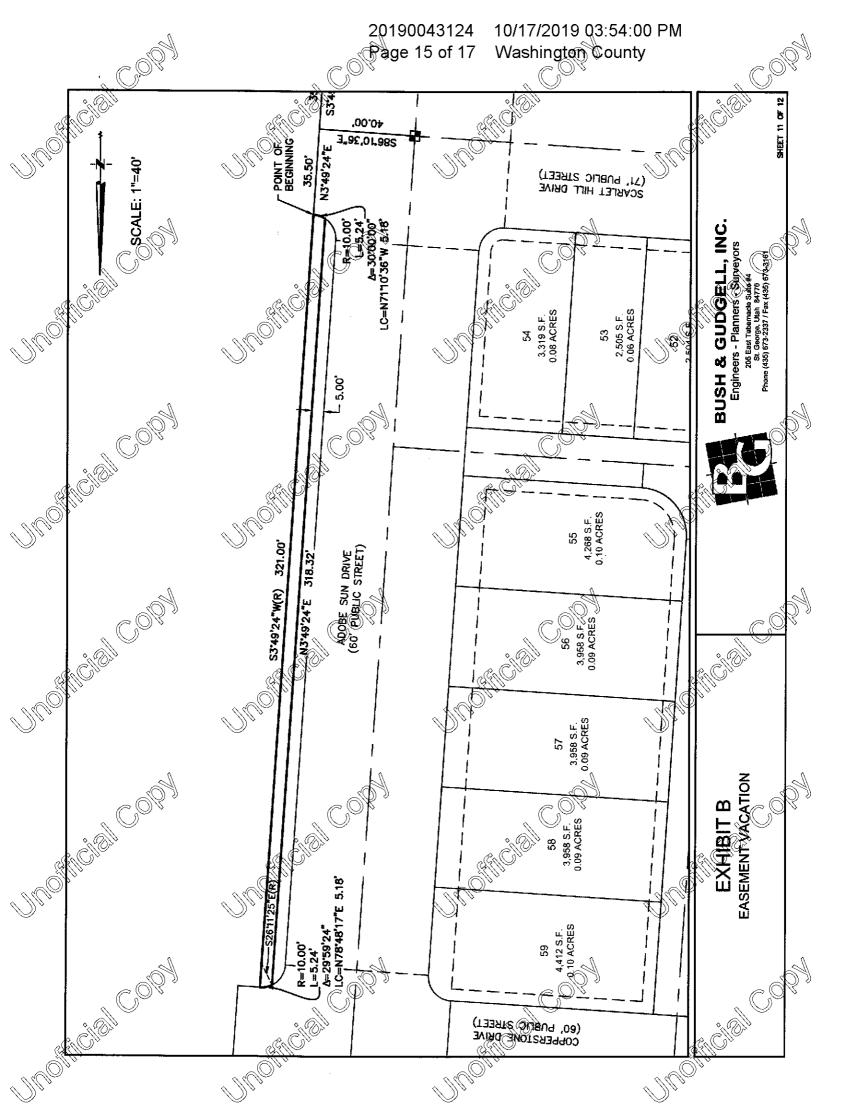


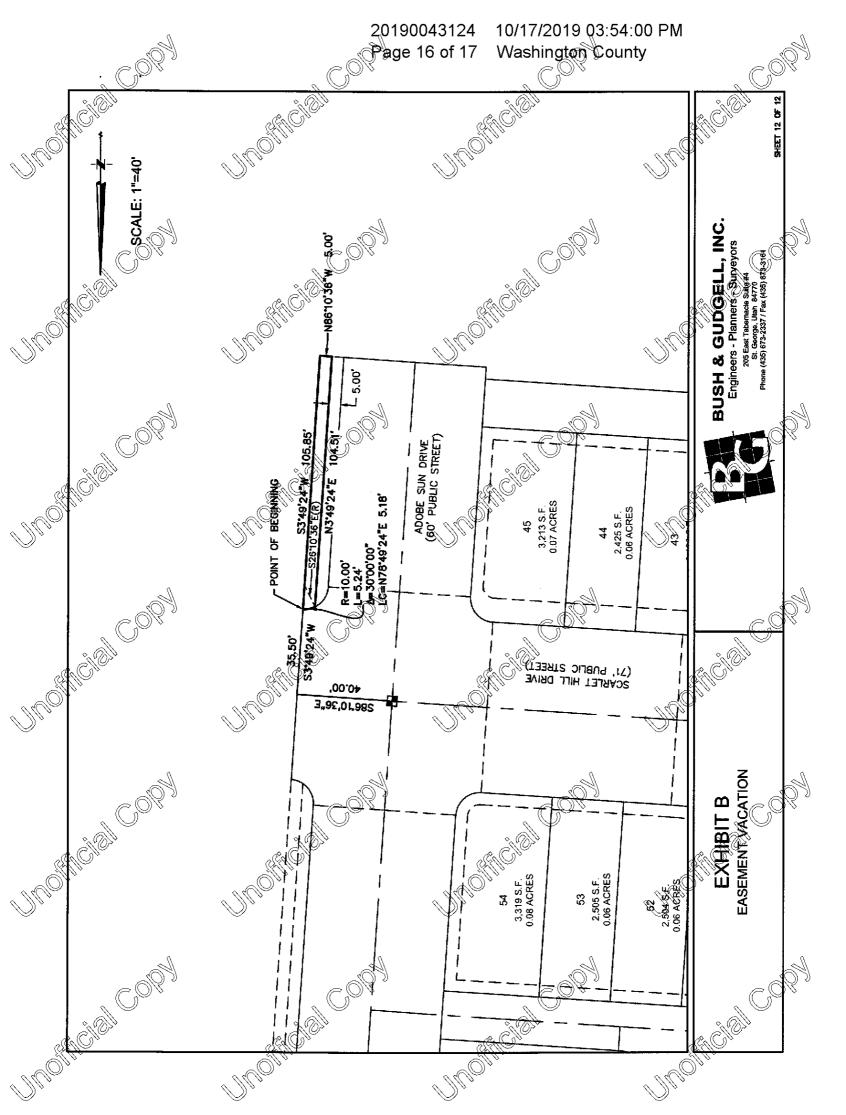












10/17/2019 Q3:54:00 PM 20190043124 Page 17 of 17 Washington County CERTIFICATION OF CITY OF ST. GEORGE ORDINANCE NO. 2019-09-006 Pursuant to Utah Code §10-3-713, I hereby certify that on the 26th day of September, 2019, the St. George City Council passed Ordinance No. 2019-09-006 and that said ordinance was posted at the St. George City Offices, 175 E. 200 N., the Washington County Library, 88 W. 100 S., and the Washington County Administrative Offices, 190E. Tabernacle on October 2019. St. George City Recorder