Entry #: 496735 10/31/2019 11:12 AM EASEMENT

Page: 1 of 7

FEE: \$40.00 BY: CHRIS ROBINSON

, Tooele County, Recorder

When Recorded, please return to: **Rocky Mountain Power** Lisa Louder/Lisa Baker 1407 West North Temple Ste. 110 Salt Lake City, UT 84116

Tooele County APN: a portion of 04-071-0-0026

GRANT OF EASEMENT

THIS GRANT OF EASEMENT ("GRANT OF EASEMENT") is entered into this day of October 2019 by HINTAU LAND CONTRACTOR day of October, 2019, by UINTAH LAND COMPANY, L.C., a Utah limited liability company, BEAVER CREEK INVESTMENTS, L.C., a Utah limited liability company, ARIMO CORPORATION, an Idaho corporation, and SKULL VALLEY COMPANY, LTD., a Utah limited partnership (collectively the "Grantors"), whose address is 925 West 100 North, Suite F, P.O. Box 540478, North Salt Lake, Utah, 84054, in consideration of the sum of Ten Dollars and other good and valuable consideration, the receipt and sufficiency of which are hereby acknowledged, hereby grants, sells, bargains, conveys and warrants, by all claiming by through or under Grantors but not otherwise, to ROCKY MOUNTAIN POWER, an unincorporated division of PacifiCorp, an Oregon corporation ("Grantee"), whose address is 1407 West North Temple, Suite 110, Salt Lake City, Utah, 84116, a perpetual, non-exclusive easement (the "Easement"), solely for the purpose of the construction, reconstruction, operation, maintenance, repair, replacement, and removal of buried or underground electric powerlines, together with all necessary or desirable (a) underground accessories and appurtenances thereto, including without limitation, wires, fibers, cables and other conductors and conduits therefore and (b) above ground pads, transformers, switches, vaults and cabinets, on, over, under, and across certain real property owned by Grantors, located in Tooele County, State of Utah and as graphically depicted on Exhibit "A" attached hereto and legally described on Exhibit "B" attached hereto.

Notwithstanding anything in this Grant of Easement to the contrary, nothing herein shall prohibit the Grantors from using the Easement or any other real property owned by Grantors adjacent thereto, for any lawful purpose, including, but not limited to any development thereon, so long as such use is not incompatible or inconsistent with the quiet enjoyment of the rights and easements granted herein.

This Grant of Easement shall be deemed to run with the real properties described on Exhibit "A" and as depicted on Exhibit "B" attached hereto and shall be binding upon and inure to the benefit of the successors and assigns of Grantors.

The provisions of this Grant of Easement shall be governed by and construed in

Entry: 496735 Page 2 of 7

accordance with the laws of the State of Utah. If any provision of this instrument or the application thereof to any person or circumstance shall be invalid or unenforceable to any extent, the remainder of this instrument and the application of such provision to other persons or circumstances shall not be affected thereby and shall be enforced to the extent permitted by applicable by law.

To the fullest extent permitted by law, the Grantors waive any right it may have to a trial by jury in respect of litigation directly or indirectly arising out of, under or in connection with this Grant of Easement. The Grantors further waive any right to consolidate any action in which a jury trial has been waived with any other action in which a jury trial cannot be or has not been waived.

The persons signing below hereby represent and warrant that they are authorized to execute this Grant of Easement.

[THE REMAINDER OF THIS PAGE IS INTENTIONALLY LEFT BLANK; SIGNATURES FOLLOW ON NEXT PAGE]

WITNESS the hands of the Grantors this 25th day of October, 2019.

UINTAH LAND COMPANY, L.C., A Utah limited liability company

BEAVER CREEK INVESTMENTS, L.C., A Utah limited liability company

Christopher F. Robinson, Manager

ARIMO CORPORATION, An Idaho corporation

SKULL VALLEY COMPANY, LTD., A Utah limited partnership

By: it General Partner, FREED SVCGP, L.C.,

A Utah limited liability company

Paul L. Freed, Manager

By: its General Partner, ROBINSON SVCGP, L.C.,


A Utah limited liability company

Christopher F. Robinson, Manager

MGR

STATE OF UTAH)
	_	SS
COUNTY OF	DAVIS	

The foregoing instrument was acknowledged before me this 25th day of October, 2019, by Christopher F. Robinson: a Manager of Uintah Land Company, L.C., a Utah limited liability company; a Manager of Beaver Creek Investments, L.C., a Utah limited liability company; the Manager of ROBINSON SVCGP, L.C., a Utah limited liability company, as General Partner of SKULL VALLEY COMPANY, LTD., a Utah limited liability company; and the President of Arimo Corporation, an Idaho corporation.




NOTARY PUBLIC
Residing At: Davis County UT

My Commission Expires:

STATE OF UTAH) ss: COUNTY OF baris)

The foregoing instrument was acknowledged before me this 29th day of October, 2019, by Paul L. Freed, the Manager of FREED SVCGP, L.C., a Utah limited liability company, as General Partner of SKULL VALLEY COMPANY, LTD., a Utah limited liability company.



NOTARY PUBLIC
Residing At: Salt Lake City

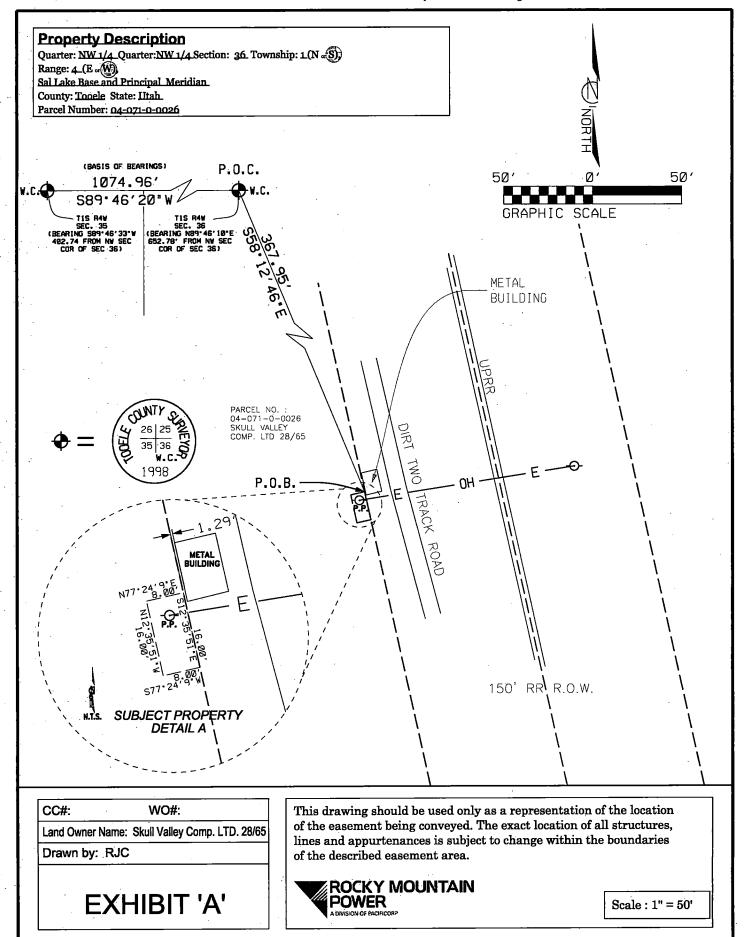
My Commission Expires: 6-29-2020

Entry: 496735 Page 5 of 7

EXHIBIT "A" TO GRANT OF EASEMENT

GRAPHIC DEPICTION OF EASEMENT

[SEE ATTACHED]



Entry: 496735 Page 7 of 7

EXHIBIT "B" TO GRANT OF EASEMENT

LEGAL DESCRIPTION OF EASEMENT

A PORTION OF TOOELE COUNTY TAX PARCEL PARCEL NO. 04-071-0-0026 DESCRIBED IN REC. NO. 173241 (BOOK 723, PAGE 271) LYING ON THE WESTERLY LINE OF THE EXISTING 150-FOOT-WIDE RAILROAD RIGHT OF WAY, LOCATED IN THE NW 1/4 OF THE NW 1/4 OF SECTION 36, TOWNSHIP 1 SOUTH, RANGE 4 WEST, SALT LAKE BASE AND MERIDIAN, COUNTY OF TOOELE, STATE OF UTAH, BEING MORE PARTICULARLY DESCRIBED AS FOLLOWS:

COMMENCING AT A POINT BEING THE EAST WITNESS CORNER OF THE NW CORNER OF SECTION 36, TOWNSHIP 1 SOUTH, RANGE 4 WEST, SALT LAKE BASE AND MERIDIAN, BEARING S89°46'20"W A DISTANCE OF 1074.96 FEET TO THE WEST WITNESS CORNER OF SAID SECTION CORNER, BEING THE BASIS OF BEARING; THENCE S58°12'46"E A DISTANCE OF 367.95 FEET, TO THE POINT OF BEGINNING;

THENCE S 12° 35' 51" E ALONG SAID WESTERLY RIGHT OF WAY LINE, A DISTANCE OF 16.00 FEET;

THENCE S 77° 24' 09" W, A DISTANCE OF 8.00 FEET;

THENCE N 12° 35' 51" W, A DISTANCE OF 16.00 FEET;

THENCE N 77° 24' 09" E, A DISTANCE OF 8.00 FEET, TO THE POINT OF BEGINNING.

CONTAINING 0.003 ACRES (128 SQ. FEET), MORE OR LESS.

TOOELE COUNTY APN: A PORTION OF 04-071-0-0026